

May 7, 2013

Mr. Desmond Kirkland COMMONWEALTH ASSOCIATES, INC. P.O. BOX 1124 Jackson, Michigan

Re: All Appropriate Inquiry Compliant Phase I Environmental Site Assessment 150 Regent Boulevard, Holland, Michigan Permanent Parcel No. 03-02-08-300-030

Dear Mr. Kirkland:

Driesenga & Associates, Inc. has performed an All Appropriate Inquiry (AAI) Compliant Phase I Environmental Site Assessment (ESA) at the above-referenced site. The enclosed report presents the findings of this investigation.

We urge you to read the entire report and to contact the undersigned with any questions you may have regarding the assessment. Thank you for the opportunity to provide environmental consulting services.

Sincerely,

DRIESENGA & ASSOCIATES, INC.

While

Michael Stork Environmental Scientist

Attachment

pc: File – 1310175.2A

Daniel S. Driesenga, P.E. Sr. Project Manager

ALL APPROPRIATE INQUIRY COMPLIANT PHASE I ENVIRONMENTAL SITE ASSESSMENT

SITE:

PERMANENT PARCEL # 03-02-08-300-030 150 REGENT BOULEVARD HOLLAND, MICHIGAN

MAY 7, 2013 D&A PROJECT NO. 1310175.2A

PREPARED FOR:

COMMONWEALTH ASSOCIATES, INC. P.O. BOX 1124 JACKSON, MICHIGAN

Prepared by:



N:\Holland\Projects\2013\1310104.2A\916 Chicago Drive Phase I ESA Report.doc



EXECUTIVE SUMMARY

An All Appropriate Inquiry (AAI) Compliant Phase I Environmental Site Assessment (ESA) of a site identified as Permanent Parcel #03-02-08-300-030 (18.79 acres), 150 Regent Boulevard in the City of Holland, Allegan County, Michigan, was performed for Commonwealth Associates, Inc. by Driesenga & Associates, Inc. (D&A). This Executive Summary does not fully describe the findings, conclusions, or recommendations of this ESA. A complete description of the findings, conclusions, and recommendations is presented within the full report.

The subject site consists primarily of undeveloped agricultural land. The parcel also includes the road area of Regent Boulevard from Washington Avenue to the east end of the boulevard. The site generally grades downward to the east and south portions of the site, toward the neighboring Tulip Drain. Historical information obtained on the subject site revealed that the property has consisted of undeveloped agricultural land dating back to at least 1947.

Environmental Records Search (ERS) performed a search of government lists of sites in the area of the subject site posing potential environmental concerns, as specified by ASTM E 1527-05. Six (6) listed sites were within the applicable radii of the subject site as noted in the ERS report. Based on our review of this information, these sites would not be expected to present a recognized environmental condition related to the subject site.

The City of Holland and Allegan County offices and/or websites were contacted for copies of tax assessor and building department records associated with the subject site. The subject site is listed as Permanent Parcel Number 03-02-08-300-030 (City of Holland) or 53-02-08-300-030 (Allegan County). Records indicate that the subject site is a vacant commercial property of 18.79 acres in size and is currently owned by Johnson Controls Interiors.

The Michigan Department of Environmental Quality (MDEQ) Kalamazoo District Office and Lansing Offices were contacted for files pertaining to the subject site. No files were found by the Remediation and Redevelopment Division or the Water Resources Division regarding the subject site. The Air Quality Division and Resource Management Division have not yet responded during this investigation. If the remaining MDEQ Divisions respond with pertinent information indicating potential environmental concerns after submittal, the Users of this ESA will be immediately notified.

The Allegan County Health Department – Environmental Health Division was contacted for potential files related to the subject site. The division responded that no information exists for the subject site.

The City of Holland Fire Department was contacted for information pertaining to the subject site. Captain Chris Tinney indicated that there are no known records related to environmental concerns in any of their files and in their Fire Records Management system.

The site grounds were visually inspected on May 3, 2013. The subject site was found to be vacant with no visual evidence of spills, above-ground storage tanks, or underground storage tanks identified during this investigation.

In conclusion, this assessment has revealed no items of a recognized environmental condition (as defined by ASTM Standard E 1527-05) in connection with the subject site.



TABLE OF CONTENTS

			Page
EXE	CUTIV	E SUMMARY	i
1.0	INTE	RODUCTION	1
	1.1	PURPOSE	1
	1.2	SCOPE OF SERVICES	
	1.3	SPECIAL TERMS AND CONDITIONS	2
	1.4	DEFINITIONS	
	1.5	LIMITATIONS AND EXCEPTIONS AND DELETIONS AND DEVIATION	JS TO
		ASTM STANDARD E 1527-05	
	1.6	DATA FAILURES AND SIGNIFICANT DATA GAPS	3
	1.7	USER RELIANCE	3
2.0	сіте	DESCRIPTION	4
2.0	2.1	LOCATION AND LEGAL DESCRIPTION	
	2.1	SITE CHARACTERISTICS	
	2.2	VICINITY CHARACTERISTICS	
	2.5	VICINIT I CHARACTERISTICS	4
3.0	USE	R PROVIDER INFORMATION	7
	3.1	TITLE RECORDS	7
	3.2	ENVIRONMENTAL LIENS OR ACTIVITY AND USE LIMITATIONS	7
	3.3	USER INTERVIEW	7
4.0	SITE	CHISTORY	8
 .	4.1	PLAT MAPS	
	4.2	SANBORN FIRE INSURANCE MAPS	
	4.3	CITY DIRECTORIES	
	4.4	TAX ASSESSOR AND BUILDING DEPARTMENT RECORDS	
	4.5	AERIAL PHOTOGRAPHS	
	4.6	INTERVIEWS	
5.0	REG	ULATORY REVIEW	
	5.1	STATE AND FEDERAL LISTS	10
	5.2	NEARBY SITES	11
	5.3	SUBJECT SITE	11
6.0	SITE	OBSERVATIONS	12
0.0	6.1	METHODOLOGY AND LIMITING CONDITIONS	
	6.2	GENERAL SITE SETTING	
	6.3	SITE OBVERSATIONS	
	0.5		14



TABLE OF CONTENTS (Continued)

7.0	CONCLUSIONS AND FINDINGS	14
8.0	OPINION	15
9.0	REFERENCES	16
10.0	SIGNATURE AND QUALIFICATIONS OF ENV. PROFESSIONALS	17

LIST OF FIGURES

FIGURE 1	Site Location Map	
FIGURE 2	Site Sketch Map6	

LIST OF APPENDICES

APPENDIX A	Title Work
APPENDIX B	User Provided Questionnaire
APPENDIX C	Sanborn Fire Insurance Maps
APPENDIX D	City Directory Review
APPENDIX E	City of Holland & Allegan County Records
APPENDIX F	Aerial Photographs
APPENDIX G	Environmental Record Search Report
APPENDIX H	Site Photographs
APPENDIX I	Qualifications of the Environmental Professionals



1.0 INTRODUCTION

An All Appropriate Inquiry (AAI) Compliant Phase I Environmental Site Assessment (ESA) of a site identified as 150 Regent Boulevard (Permanent Parcel # 03-02-08-300-030) in the City of Holland, Allegan County, Michigan, was performed for Commonwealth Associates, Inc. by Driesenga & Associates, Inc. (D&A). D&A personnel collected data for the ESA during the time period dating from April 25 to May 6, 2013.

1.1 PURPOSE

This AAI Compliant Phase I ESA was performed to allow the *USER* of this report to claim protection from Federal Comprehensive Environmental Response, Compensation, and Liability Act (CERCLA) liability as an innocent landowner, a bona fide prospective purchaser, or a contiguous property owner. CERCLA provides a defense for environmental liability if pre-acquisition practices are undertaken which constitute appropriate inquiry into the previous ownership and uses of the property consistent with good commercial or customary practice.

On November 1, 2005, the American Society for Testing and Materials (ASTM) International approved its current edition to the Standard Practice for ESAs – Phase I ESA Process. The current edition is designated as E 1527-05. On November 1, 2006, the Environmental Protection Agency's (EPA's) rule which establishes federal standards for conducting environmental due diligence became effective. EPA's final AAI rule establishes specific regulatory requirements for conducting "all appropriate inquires" into the previous ownership, operations, and environmental conditions of a property consistent with good commercial or customary practice. The EPA currently recognizes the revised ASTM Standard E 1527-05 as compliant with the AAI Rule. This ESA was conducted in accordance with ASTM Standard E 1527-05.

Similarly, this ESA was performed to provide a "diligent purchaser defense" pursuant to Section 20126(3) (h) of Part 201 of the Michigan Natural Resources and Environmental Protection Act (Act 451 P.A. of 1994, as amended). Under Part 201, this ESA is also an integral first step in conducting a "Baseline Environmental Assessment" if evidence of contamination exists.

1.2 SCOPE OF SERVICES

The scope of services performed for this AAI Compliant Phase I ESA included a historical and regulatory records review, interviews with persons familiar with the site history, and a visual observation of the site grounds to determine if any recognized environmental conditions exist at the subject site, per ASTM Standard E 1527-05.

The records search included a review of applicable local government files, library records, aerial photographs, state and county health department files, and lists of sites of environmental contamination, within applicable radii, as specified by ASTM Standard E 1527-05.



The site review included interviews with persons familiar with the history of the site and past operations, and a review of records pertaining to underground storage tanks (USTs) and hazardous substances, if available. Adjacent properties were also viewed for potential impact to the site.

Additional items required to conform to the current ASTM Standard include a review of title records and environmental liens or activity and an evaluation of specialized knowledge or experience, purchase price of the property, and commonly known or reasonably ascertainable information concerning the subject site.

This AAI Phase I Compliant Phase I ESA was managed and overseen by an Environmental Professional (EP) as required and defined by ASTM Standard E 1527-05.

1.3 SPECIAL TERMS AND CONDITIONS

The scope of this ESA was limited to the matters expressly presented in this report. Pursuant to ASTM Standard E 1527-05, no detailed inspection for radon, mold, wetlands, asbestos-containing materials, lead in drinking water or lead-containing materials was conducted. In addition, no laboratory analytical testing of subsurface soils or groundwater was performed as part of this assessment.

In preparing this report, D&A has relied upon information derived from secondary sources and personal interviews. Except as set forth in this report, D&A has made no independent investigation as to the accuracy or completeness of the information derived from the secondary sources and personal interviews, and therefore cannot guarantee that such information is accurate and complete.

All information referenced in this ESA is on file at the offices of D&A. Any documentation not included in the appendices of this report is available for review at the offices of D&A, or can be supplied upon request.

All findings, conclusions, and recommendations stated in this report are based upon facts and circumstances as they existed during the time that the data for this ESA was collected. A change in any fact or circumstance upon which this report is based may affect the information contained in this report.

The conclusions of this ESA are based upon the scope of services described herein and are intended to function as indicators of potential environmental impact (or lack thereof) from readily determined historical or current activities conducted at, or in close proximity of, the subject site. The results and conclusions of this study do not insure, warrant, or represent that no additional environmental issues would be discovered if a more thorough evaluation was undertaken.

This ESA was not conducted as an operational audit to determine the environmental compliance status of the subject site. D&A makes no representation or warranty that the implementation or use of the findings, conclusions, or recommendations of this report will result in compliance with applicable law as related to any operations conducted at the site.



1.4 **DEFINITIONS**

ASTM Standard E 1527-05 defines "recognized environmental conditions" as "the presence or likely presence of any hazardous substances or petroleum products on a property under conditions that indicate an existing release, a past release, or a material threat of a release of any hazardous substances or petroleum products into structures on the property or into the ground, groundwater, or surface water of the property. The term includes hazardous substances or petroleum products even under conditions in compliance with laws. The term is not intended to include de minimis conditions that generally do not present a material risk of harm to public health or the environment and that generally would not be the subject of an enforcement action if brought to the attention of appropriate governmental agencies."

1.5 LIMITATIONS AND EXCEPTIONS AND DELETIONS AND DEVIATONS TO ASTM STANDARD E 1527-05

D&A has performed this assessment in conformance with the scope and limitations of ASTM Standard E 1527-05. No exceptions or deletions from this standard were made or intended.

1.6 DATA FAILURES AND SIGNIFICANT DATA GAPS

The following data failures were noted during this investigation:

• As of the date of this report, the Michigan Department of Environmental Quality (MDEQ) Air Quality Division and Resource Management Division - Kalamazoo District and Lansing Offices has not yet responded to our Freedom of Information Act (FOIA) request for potential files related to the subject site. Given the history of the site, we consider this to be a minor data failure.

1.7 USER RELIANCE

This report has been prepared for the benefit of Commonwealth Associates, Inc. and may not be relied upon by any other person or entity without written authorization of D&A.



2.0 SITE DESCRIPTION

2.1 LOCATION AND LEGAL DESCRIPTION

As shown on Figure 1, the subject site is located in the N 1/2 of the SW ¼ of Section 8, Township 4 North, Range 15 West, in the City of Holland, Allegan County, Michigan. The site contains the majority of Regent Boulevard and the property east and south of the road. The permanent parcel number for the subject site is 03-02-08-300-030.

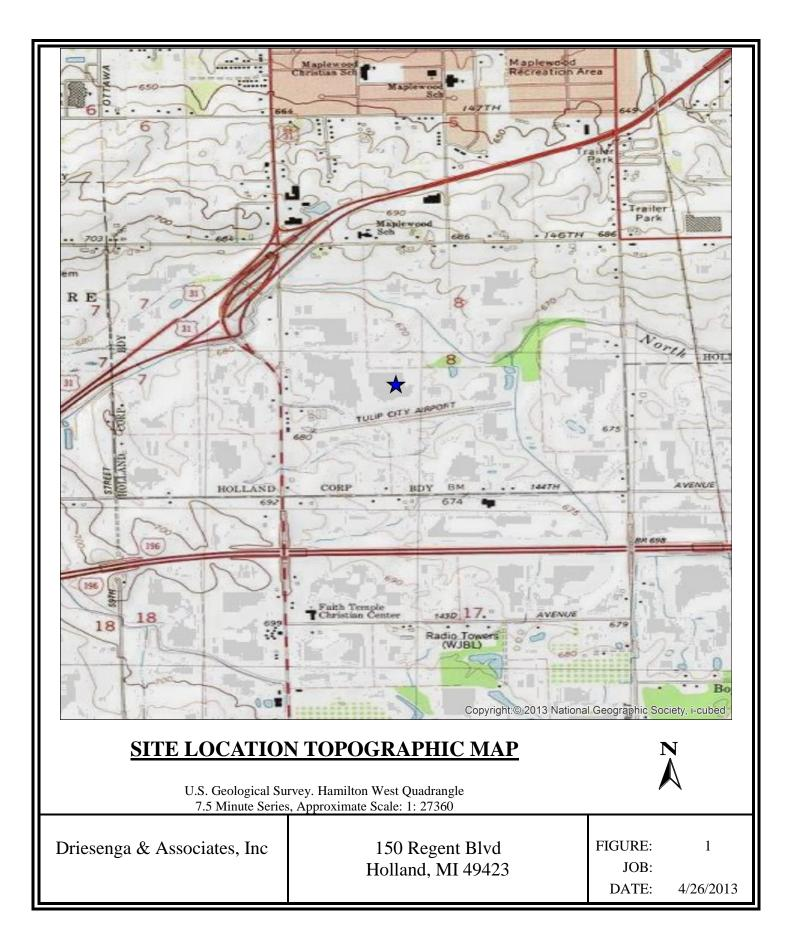
2.2 SITE CHARACTERISTICS

The subject parcel is 18.79 acres in size, and is generally flat with a slight downward slope to the east and south. The majority of the site is vacant, agricultural property. Regent Boulevard is an asphalt paved road and median development with partial concrete curb and gutter (west end) and road side ditches to the north and south (east end). The asphalt pavement is in moderate to poor condition with abundant alligator cracking throughout. A stormwater line crosses near the north boundary line toward the Tulip Drain to the east. A few stands of mature trees and native vegetation are located primarily along the south side ditch of Regent Boulevard and more at the east end of the subject site. A Site Sketch Map noting the current property features is shown on Figure 2.

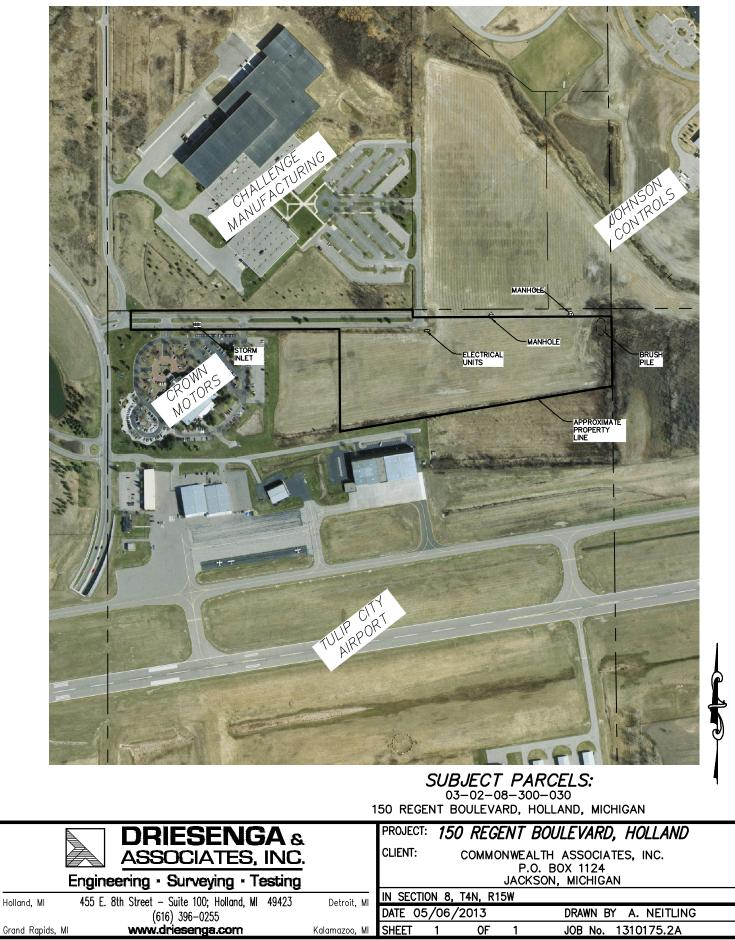
2.3 VICINITY CHARACTERISTICS

A visual observation of nearby sites was performed to determine the potential for industrial activity, USTs, and/or landfills that may impact the subject site. The subject site is located in an area of primarily commercial, aviation, agricultural and industrial usage. Tulip City Airport and associated businesses are located to the south, Crown Motors Auto Sales is located to the west, Challenge Machine is located to the north and northwest and primarily undeveloped land is located to the east of the subject site. Further discussion of nearby sites and their potential impact to the subject site, or lack thereof, is provided in Section 5.0.

Given the topography in the general area of the subject site, as shown on the United States Geological Survey (USGS) topographic map in Figure 1, based on the prevailing local topography, we expect surface water to flow to the south and east, but with the regional topography, groundwater is expected to flow to the northwest toward Lake Macatawa and Lake Michigan.



SITE SKETCH



N: \Holland\Projects\2011\1110007.3A\dwg\1110007-SBOR-A.dwg 2/7/2011 10:19:10 AM EST



3.0 USER PROVIDED INFORMATION

3.1 TITLE RECORDS

Mr. Desmond Kirkland of Commonwealth Associates, Inc. provided a Commitment for Title Insurance issued by Fidelity National Title Insurance Company dated April 9, 2013 for the subject property (see Appendix A).

3.2 ENVIRONMENTAL LIENS OR ACTIVITY AND USE LIMITATIONS

Through a questionnaire provided by D&A to the user, Mr. Desmond Kirkland (representative for purchaser of this property) was not aware of any environmental liens or any activity and use limitations (AULs) pertaining to the subject site. Additionally, our review of the title records did not reveal any environmental liens or AULs.

3.3 USER INTERVIEW

Mr. Desmond Kirkland completed the User Provided Questionnaire as requested by D&A (see Appendix B). Based on the information from this questionnaire, Mr. Kirkland indicated that the AAI Compliant Phase I ESA was being performed "as a part of the due diligence requirements when funding from state and federal agencies are used in purchasing property in fee simple for Airport projects". He was not aware of any pending, threatened, or past litigation or administrative proceedings relevant to hazardous substances or petroleum products in, on, or from the property, or of any notices from any government entity regarding any possible violation of environmental laws or possible liability relating to hazardous substances or petroleum products. In addition, Mr. Kirkland was not aware of any past or present environmental liens against the site. He did not have any specialized and/or actual knowledge or experience of the subject site that would indicate a recognized environmental condition. Mr. Kirkland stated that he is not aware of any previous environmental studies associated with the subject property. He was not aware of any commonly known or reasonably ascertainable information within the local community that would indicate a recognized environmental condition in connection with the subject site.



4.0 SITE HISTORY

4.1 PLAT MAPS

Historical Allegan County Plat Maps were reviewed for the subject property at the Herrick District Library, Main Branch in Holland, Michigan to identify historical land ownership. The following summary depicts ownership information from the Historical Plat Maps:

1864 – No Ownership Label
1873 – C. Lokker / KVR Breen / A. Messing
1895 – B. Lundwink / A. VanZanlen / I. Koeman
1913 – A. VanZanlen / Andrew Koeman
1954 – R. DeWaard / M. Genzink / John Jacobs
1958 – R. DeWaard / Genzink
1962 to 1984 – No detail within Holland City Limits
1987-89 to 1996 – Prince Corp.
2007 - JCI

No sources of environmental concern were noted at or in the vicinity of the subject parcel as ascertained in the observed plat maps from 1864 to 2007.

4.2 SANBORN FIRE INSURANCE MAPS

ERS was contacted for copies of historical Fire Insurance Maps for the subject site and surrounding area. ERS responded that no historical fire insurance maps are available for the referenced site. A "No Coverage" letter was provided (Appendix C).

4.3 CITY DIRECTORIES

Polk's City Directories, which list site occupants by address, were compiled by ERS and were reviewed by D&A personnel to obtain historical ownership information on the subject site. The following summary depicts historical ownership information for 150 Regent Boulevard as listed in the City Directories:

1921 to 2013 – No Address Listed

A detailed listing of the businesses at this and adjacent locations is included on the City Directories in Appendix D.

4.4 TAX ASSESSOR AND BUILDING DEPARTMENT RECORDS

The City of Holland and Allegan County offices and websites were contacted for copies of tax assessor and building department records associated with the subject site. Records indicate that the subject site is a vacant commercial property of 18.79 acres in size and is currently owned by Johnson Controls Interiors. Pertinent copies of the records for the subject site are included in Appendix E.



No items of a recognized environmental condition were identified related to the subject site within the viewed county and township records.

4.5 AERIAL PHOTOGRAPHS

Aerial photographs dating 1947, 1956, 1969, 1975, 1981, 1986, 1997, and 2005, which include the subject site, were obtained from ERS. Copies of the aerial photographs are presented in Appendix F.

Aerial photographs of the subject parcel depict the property as being utilized for agricultural purposes from 1947 to 2005. Regent Boulevard first appears in 1981 and remains similar in appearance to today. No items of a recognized environmental condition were identified related to the subject site or surrounding area in the aerial photographs.

4.6 INTERVIEWS

Mr. David Hightower (representative of current owner) was interviewed for information pertaining to the subject site. Mr. Hightower indicated through a completed Knowledgeable Site Questionnaire that JCI has owned the property for over 16 years. Mr. Hightower stated that he is unaware of any recognized environmental conditions associated with the site (including above or underground storage tanks), hydrogeologic studies of the site or adjacent sites, geotechnical investigations, hazardous waste generator notices or deed restrictions which would limit the use of the property. Additionally, he was unaware of any pending, threatened, or past litigation or administrative proceedings relevant to hazardous substances or petroleum products in, on, or from the property, or of any notices from any government entity regarding any possible violation of environmental laws or possible liability relating to hazardous substances or petroleum products.



5.0 REGULATORY REVIEW

5.1 STATE AND FEDERAL LISTS

A review of sites listed by State and Federal agencies as posing known or potential environmental concern, as specified by ASTM Standard E 1527-05, was performed by ERS. The review was conducted to determine if the subject site, or any sites located near it, are listed by State and Federal agencies. A copy of the ERS report dated April 26, 2013, is provided in Appendix G. In accordance with ASTM Standard E 1527-05, the lists reviewed and approximate search distances from the subject site are denoted below and on the Environmental ERS Search Summary Report page (Page 1).

Name of List	Approximate Search Radius (miles)
EPA – Federal National Priority List (NPL)	1.0
Federal Comprehensive Environmental Response, Compensation, and Liability Information System (CERCLIS) List	0.5
Federal Comprehensive Environmental Response, Compensation, and Liability Information System (CERCLIS) No Further Remedial Action Planned (NFRAP) List	0.5
Federal Resource Conservation and Recovery Act (RCRA) Hazardous Waste Treatment, Storage, and Disposal Facilities Subject to Corrective Actions (CORRACTS) List	1.0
Federal Resource Conservation and Recovery Act (RCRA) Hazardous Waste Treatment, Storage, and Disposal Facilities not Subject to Corrective Actions (NON-CORRACTS) List	0.5
Federal Emergency Response Notification (ERNS) List	Property only
Federal RCRA Hazardous Waste Generators List	site and adjoining sites
Michigan Environmental Response Act (Part 201) Sites of Environmental Contamination List	1.0
Michigan Sanitary Landfill and Waste Disposal Sites List	0.5
Michigan State Police Fire Marshal's List of Registered Underground Storage Tanks (USTs)	site and adjoining sites
Michigan Leaking UST List	0.5
Federal Land Use List	0.5
Brownfield Sites List	0.5

A total of 6 listed sites were identified within the search distance radius listed above. Of these sites, all 6 are on lists that do not indicate the presence of contaminants in soil and/or groundwater and would not be expected to pose a recognized environmental condition to the subject site.



Based on a review of the USGS map provided on Figure 1, groundwater flow in the area of the subject site would be expected to flow northwest towards Lake Macatawa.

The ERS database report is only a summary of listed sites, and does not indicate if contaminants have migrated downstream from the listed sites. Although there is potential for contamination from these off-site facilities to migrate to the subject site, it should be noted that Part 201 of the Michigan Natural Resources and Environmental Protection Act, P.A. 451 of 1994 Section 20126 (4)(c), states that "The owner or operator of property onto which contamination has migrated [is not liable] unless that person is responsible for an activity causing the release that is the source of the contamination." Given that groundwater is not utilized at the subject site, any potential impacts from the above noted sites that may migrate beneath the subject site would not be expected to create a health concern.

5.2 NEARBY SITES

A cursory visual observation of the sites surrounding the subject site was made by D&A personnel via public thoroughfares during this assessment. The subject site is located in an area of primarily commercial, aviation, agricultural and industrial usage. Tulip City Airport and associated businesses are located to the south, Crown Motors Auto Sales is located to the west, Challenge Machine is located to the north and northwest and primarily undeveloped land is located to the east of the subject site. No items of a recognized environmental condition were observed related to these sites.

5.3 SUBJECT SITE

The Michigan Department of Environmental Quality (MDEQ) Kalamazoo District Office and Lansing Offices were contacted for files pertaining to the subject site. No files were found by the Remediation and Redevelopment Division or the Water Resources Division regarding the subject site. The Air Quality Division and Resource Management Division have not yet responded during this investigation. If the remaining MDEQ Divisions respond with pertinent information indicating potential environmental concerns after submittal, the Users of this ESA will be immediately notified.

The Allegan County Health Department – Environmental Health Division was contacted for potential files related to the subject site. The division responded that no information exists for the subject site.

The City of Holland Fire Department was contacted for information pertaining to the subject site. Captain Chris Tinney indicated that there are no known records in any of their files and Fire Records Management system.



6.0 SITE OBSERVATIONS

6.1 METHODOLOGY AND LIMITING CONDITIONS

Mr. Michael Stork of D&A performed visual observations of the site grounds on May 2, 2013. The observations were performed to determine if any recognized environmental concerns exist at the subject site. Photographs of the subject site are presented in Appendix H and a Site Map is shown on Figure 2.

No limiting conditions at the time of the site inspection were noted.

6.2 GENERAL SITE SETTING

The subject parcel is 18.79 acres in size, and is generally flat with a slight downward slope to the east and south. The majority of the site is vacant, agricultural property. Regent Boulevard is an asphalt paved road and median development with road side ditches to the north and south. The asphalt pavement is in moderate to poor condition with abundant alligator cracking throughout. A stormwater line crosses near the north boundary line toward the Tulip Drain to the east. A few stands of mature trees and native vegetation are located primarily along the south side ditch of Regent Boulevard and more at the east end of the subject site.

6.3 SITE OBSERVATIONS

6.3.1 Aboveground Storage Tanks

No evidence of aboveground storage tanks was observed on the subject site during the site reconnaissance.

6.3.2 Underground Storage Tanks

No evidence of underground storage tanks was observed on the subject site during the site reconnaissance.

6.3.3 Hazardous Substances and Petroleum Products

No evidence of hazardous substances or petroleum products was identified on the subject site during the site reconnaissance.

6.3.4 Other Containers

No storage containers were observed on the subject site.



6.3.5 PCB-Containing Equipment

Two pad-mounted electrical units (switch & fuse and a capacitor bank) are situated at the southeast end of Regent Boulevard. Mr. Mike Buikema, of the Holland BPW, was contacted for information relating to the units and their possible use of PCB's when constructed. According to Mr. Buikema, neither of the units contains PCB's.

6.3.6 Spills and Releases

No spills or releases were identified on the site grounds during the site reconnaissance.

6.3.7 Discharge Features

Concrete curb and gutter, with one storm inlet, exists along the south side of Regent Boulevard, in front of Crown Motors. Away from that point, road side ditches border the roadway to the north and south. At the east end of Regent Boulevard, the ditch connects to a buried storm culvert that carries stormwater from Regent Boulevard to the Tulip Drain, at the east end of the site.

6.3.8 Solid Waste Dumping

Various small amounts of refuse are located around the south road side ditch and at the east end of Regent Boulevard. Large piles of discarded brush have been pushed to the east side tree line. Nothing was noted that would indicate an environmentally hazardous condition.

6.3.9 Pits, Ponds, or Lagoons

No pits, ponds or lagoons were observed on the site grounds during the site reconnaissance.

6.3.10 Stained Soils and Stressed Vegetation

No stained soil or stressed vegetation was observed across the subject site during the site reconnaissance.

6.3.11 Wells/Water Supply

No wells were observed on the subject site during the site reconnaissance.

6.3.12 Sanitary Sewer/Septic Systems

No evidence of a septic system was observed during the site reconnaissance.

6.3.13 Heat Source

No heat sources exist at the subject site.



7.0 CONCLUSIONS AND FINDINGS

D&A has performed a Phase I Environmental Site Assessment in conformance with the scope and limitations of ASTM Standard E 1527-05 of a site identified as Permanent Parcel # 03-02-08-300-030 in the City of Holland, Allegan County, Michigan. Any exceptions to, or deletions from, this practice are described in Section 1.5 of this report.

In conclusion, this assessment has revealed no evidence of recognized environmental conditions (as defined by ASTM Standard E 1527-05) in connection with the subject site.



8.0 OPINION

It is our opinion that based on the scope of services performed for this AAI Compliant Phase I ESA, the items identified in Section 7.0 of this report were the only recognized environmental conditions identified during this investigation.



9.0 REFERENCES

D&A has utilized the following published sources to prepare the ESA for the subject site:

ASTM E 1527-05 Standard Practice for Environmental Site Assessments: Phase I Environmental Site Assessment Process, West Conshohocken, PA, November 2005.

Aerial photographs dating 1947, 1956, 1969, 1975, 1981, 1986, 1997, & 2005 from ERS.

Allegan County Land Atlas & Plat Books dated 1864, 1873, 1895, 1913, 1954, 1958, 1962, 1966, 1969, 1974, 1979, 1984, 1987-89, 1990, 1993, 1996, and 2007as observed from the Herrick District Library, Main Branch in Holland, Michigan..

City of Holland and Allegan County online and physical tax assessment and building records.

Polk's City Directories dated 1921, 1960, 1965, 1970, 1975, 1980, 1985, 1990, 1995, 2001, 2006 and 2013 as complied by ERS.

United States Department of the Interior Geological Survey, 7.5 Minute Series, Topographic Map, 1981.



10.0 SIGNATURE AND QUALIFICATIONS OF ENVIRONMENTAL PROFESSIONALS

I declare that, to the best of my professional knowledge and belief, I meet the definition of *Environmental Professional* as defined in Part 312.10 of 40 CFR 312 and I have the specific qualifications based on education, training, and experience to assess a property of the nature, history, and setting of the subject site. I have developed and performed the all appropriate inquires in conformance with the standards and practices set forth in 40 CFR Part 312.

Sincerely,

DRIESENGA & ASSOCIATES, INC.

Michael Stork Environmental Scientist

Daniel S. Driesenga, P.E. Sr. Project Manager

APPENDIX A

• TITLE WORK •

SCHEDULE A

- 1. Effective Date: April 9, 2013 at 08:00 AM
- 2. Policy or Policies to be issued:
 - (a) X Owner's Policy (ALTA Owners (2006))
 Proposed Insured:
 West Michigan Regional Airport
 - (b) Loan Policy () Proposed Insured:
- 3. The estate or interest in the land described or referred to in this Commitment is Fee Simple.
- Title to the Fee Simple estate or interest in the land is at the Effective Date vested in: Prince LLC of Michigan, as to Parcel A Prince Corporation, a Michigan corporation, as to Parcel B
- 5. The land referred to in the Commitment, situated in the City of Holland, County of Allegan, State of Michigan, is described as follows:

SEE SCHEDULE C ATTACHED HERETO

P.P.# 53-02-08-300-030



Lighthouse Title Inc. 877 East 16th Street Holland, MI 49423 Phone: (616)393-9240 Fax: (616)393-9237 Examined By: Dan Kaboos

Valid only if Schedule B and Cover are Attached

ALTA Commitment Schedule A (6/17/06)

(13-04120484.PFD/13-04120484/17)

Amount \$ 1,000.00

SCHEDULE B-I

Requirements:

1. The following requirements must be met:

(a) Pay the agreed amounts for the interest in the land and/or the mortgage to be insured.

(b) Pay us the premiums, fees, and charges for the policy.

(c) Record documents satisfactory to us creating the interest in the land and/or the mortgage to be insured must be signed, delivered, and recorded.

(d) You must tell us in writing the name of anyone not referred to in this Commitment who will get an interest in the land or who will make a loan on the land. We may make additional requirements or exceptions.

(e) Pay taxes and assessments unless shown as paid.

- Note for Information: If, per Public Act 201 of 2010, the land to be insured is defined as 2. "Commercial Real Estate" and the proposed transaction is or will be the subject of a written commission agreement running in favor of a commercial real estate broker, the Company shall be immediately notified and this Commitment will be revised and made subject to such further requirements and exceptions as deemed necessary.
- 3. Record an instrument correcting the description in the vesting deed as recorded in Liber 1714, Page 920, said description fails to close.
- Record a Warranty Deed from Johnson Controls Interiors, LLC, a Michigan limited liability company 4. fka Prince LLC, a Michigan limited liability company to West Michigan Regional Airport. (As to Parcel A)
- 5. Record a Warranty Deed from Johnson Controls Technology Company, a Michigan corporation fka Prince Corporation, a Michigan corporation to West Michigan Regional Airport. (As to Parcel B)
- 6. Prior to Closing furnish to the Company a certified copy of (1) the Articles of Organization (with all amendments) of Johnson Controls Interiors, LLC, and (2) the Operating Agreement (with all amendments), along with a certificate from the Michigan Department of Commerce-Corporation and Securities Bureau indicating proper filing of the articles. This commitment is subject to any further requirements that shall then be deemed necessary.
- Prior to Closing furnish to the Company a certified true copy of the Resolution of the Board of 7. Directors of Johnson Controls Technology Company, a Michigan Corporation, authorizing the sale of the subject land and directing the proper officers to execute the deed on behalf of the Corporation.
- A legal description of the property to be insured was not furnished at the time of application. Please 8. immediately verify that the description as shown herein covers all of the intended property. Any additions or deletions should immediately be communicated to the issuing office.
- 9. Taxes examined and found paid through 2012. 2012 Winter taxes are paid in the amount of \$ 2,116.38. 2012 Summer taxes are paid in the amount of \$ 7,113.89. Tax Information: 150 Regent Blvd; Holland, MI 49423 Tax Parcel No.: 53-02-08-300-030 State Equalized Value: \$ 162,500 (2012) Taxable Value \$ 162,500 (2012) School District: Hamilton Special Assessments: None.

Schedule B (6/17/06)

- 10. NOTE: Tax information obtained from the local taxing authority discloses the 2012 taxes were assessed as 0% Homestead property. The homestead exemption status is for informational purposes only, the accuracy of which is neither guaranteed nor insured. No liability is assumed by the company issuing the title insurance policy(ies) for any tax increase occasioned by retroactive reassessment of change in land usage or loss of any homestead exemption status for the insured premises. Any questions regarding the current homestead status of the property should be directed to the local taxing authority.
- 11. Utilities not examined. For current information contact the City of Holland.

ALTA Commitment Schedule B (6/17/06)

÷.

SCHEDULE B-II

Schedule B of the policy or policies to be issued will contain exceptions to the following matters unless the same are disposed of to the satisfaction of the Company:

- 1. Taxes and assessments not yet due and payable at Commitment Effective Date.
- 2. Any Owners policy issued will have the following exceptions unless they are taken care of to our satisfaction:

(a) Rights or claims of parties in possession not shown of record.

(b) Unrecorded water, mineral and oil rights, unrecorded easements and claims of easement, boundary line disputes not disclosed of record.

(c) Such statement of facts as would be disclosed by an accurate survey or personal inspection of the premises.

(d) Mechanics' liens not of record.

(e) Restriction upon the use of the premises not appearing in the chain of title.

(f) The dower or homestead rights, if any, of the wife of any individual shown herein to be a party in interest.

- 3. Taxes and assessments that become a lien against the property after date of closing. The Company assumes no liability for tax increases occasioned by retroactive revaluation, changes in the land usage or loss of any homestead exemption status for the insured premises.
- 4. All oil, gas and mineral interests of every kind and nature and all rights pertinent thereto.
- 5. Rights of the public and of any governmental unit in any part thereof taken, used, or deeded for street, road, or highway purposes.
- 6. Utility easement created by instrument recorded in Liber 1108, Page 240, Allegan County Records.
- 7. Right of Way granted to Michigan Power Company disclosed by instrument recorded in Liber 1072, Page 25, and assigned in Liber 1165, Page 31, Allegan County Records.
- 8. Utility easement created by instrument recorded in Liber 1073, Page 683, Allegan County Records.
- 9. Easement granted to Michigan Bell Telephone Company disclosed by instrument recorded in Liber 270, Page 70, Allegan County Records.
- 10. Right of Way granted to State of Michigan disclosed by instrument recorded in Liber 283, Page 525, Allegan County Records.
- 11. Loss or damage sustained as a result of any discrepancy between the assessed description and the legal description as set forth in Schedule A hereof.

Lighthouse Title Inc.



PRIVACY POLICY

We Are Committed to Safeguarding Customer Information

In order to better serve your needs now and in the future, we may ask you to provide us with certain information. We understand that you may be concerned about what we will do with this information – particularly any personal or financial information. We agree that you have a right to know how we will use the personal information that you provide to us. Therefore, we have adopted this Privacy Policy to govern the use and handling of your personal information.

Applicability

This Privacy Policy governs our use of the information that you provide to us. It does not govern the manner in which we may use information we have obtained from any other source, such as information obtained from a public record or from another person or entity.

Information We Collect About You

Depending upon which of our services you are using, the types of nonpublic personal information that we may collect include:

- > Information we receive from you on applications, forms and in other communications to us, whether in writing, in person, by telephone or any other means
- > Information we collect from you to underwrite a policy
- > Information obtained when verifying the information you provide on an application or other form (including information from your driving records)
- > Information about your transactions with us, or others including those companies that work closely with us to provide you with diverse products and services
- > Information we may obtain from consumer purchasing and census data providers to develop competitive marketing programs for our customers

Use of Information

We request information from you for our own legitimate business purposes and not for the benefit of any nonaffiliated party. Therefore, we will not release your information to nonaffiliated parties except:

- 1. as necessary for us to provide the product or service you have requested from us; or
- 2. as permitted by law.

We may, however, store such information indefinitely, including the period after which any customer relationship has ceased. Such information may be used for any internal purpose such as quality control efforts or customer analysis. We may also provide all of the types of nonpublic personal information listed above to one or more of our affiliated companies. Such affiliated companies include financial service providers, such as title insurers, property and casualty insurers, and trust and investment advisory companies, or companies involved in real estate services, such as appraisal companies, home warranty companies and escrow companies. Furthermore, we may also provide all the information we collect, as described above, to companies that perform marketing services on our behalf, on behalf of our affiliated companies, or to other financial institutions with whom we or our affiliated companies have joint marketing agreements.

How to Opt Out Of or Stop Certain Disclosures About You

You may opt out of any disclosures that we make of nonpublic personal financial information about you to unaffiliated third parties. At this time, we do not intend to make disclosures of your nonpublic personal financial information to nonaffiliated third parties. Further, the opt out does not apply to disclosures that are legally permitted or to disclosures we make to companies that perform services on our behalf or to other insurance companies or financial institutions that have joint marketing agreements with us.

How We Protect Your Information

We will use our best efforts to ensure that no unauthorized parties have access to any of your information. We restrict access to nonpublic personal information about you to those individuals and entities who need to know that information to provide products or services to you. We will use our best efforts to train and oversee our employees and agents to ensure that your information will be handled responsibly and in accordance with this Privacy Policy. We currently maintain physical, electronic and procedural safeguards that comply with federal regulations to guard your nonpublic personal information.

Disclosure of Information to Parties that Provide Services To Us

We may disclose all of the financial information we collect, as described above, to companies that perform marketing or other services on our behalf or to other insurance companies or financial institutions with whom we have joint marketing agreements, so that we may provide customers with competitive products and services. These institutions include, but are not limited to, insurance rating agencies, claims adjustment companies, title insurance companies, health care providers, reinsurers, actuarial agencies and regulatory agencies.

We may also disclose nonpublic personal financial or health information about you under circumstances as permitted or required by law. These disclosures typically include information to process transactions on your behalf, conduct the operations of our company, follow your instructions as you authorize, or protect the security of our records. We may not disclose personal health information beyond that required by law or to conduct our business unless expressly authorized by you in writing.

Former Customers

Even if you are no longer our customer, our Privacy Policy will continue to apply to you.

What You Can Do to Help

Our Company is committed to protecting the privacy of its policyholders. You can help by following these simple guidelines:

- Protect your policy numbers and information
- Use caution when disclosing your policy numbers, social security numbers, etc., to other persons. If someone calls you and explains that the call is on our behalf and asks for your policy number or social security number, you should beware. Our company staff will have access to your information and will not need to ask for it.
- Keep your information current. It is important that we have current information on how to reach you. If we detect potentially fraudulent or unauthorized activity, we will attempt to contact you immediately. If your address or phone number changes, please let us know.
- > Let us know if you have questions. Please do not hesitate to call us. We are here to serve you.

Commitment Number: 13-04120484 REVCommitment Effective Date: April 9, 2013

SCHEDULE C

PROPERTY DESCRIPTION

The land referred to in this Commitment, situated in the City of Holland, County of Allegan, State of Michigan, is described as:

Parcel A:

Part of the North 1/2 of the Southwest 1/4 of Section 8, Town 4 North, Range 15 West, described as beginning at a point on the West line of Section 8 distant South 01 degrees 13 minutes 09 seconds East 100 feet from the West 1/4 corner of Section 8 and proceeding North 88 degrees 32 minutes 50 seconds East 1206 feet parallel with and 100 feet South of the East and West 1/4 line of Section 8; thence South about 550 feet to the Northerly line of Airport property; thence North 79 degrees 37 minutes 54 seconds East to a point on the North-South 1/4 line of Section 8 that is South 01 degrees 57 minutes 36 seconds East 411.97 feet from the center post of said section; thence North to the East-West 1/4 line; thence West 2640 feet to the West line of Section 8; thence South 40 feet of the East 1034.54 feet of the Southwest 1/4 of Section 8. Also except part of the Southwest 1/4 of Section 8, Town 4 North, Range 15 West, described as beginning at the West 1/4 corner of Section 8 and proceeding thence North 89 degrees 45 minutes 20 seconds East 120.00 feet along the East and West 1/4 line of Section 8; thence South 00 degrees 14 minutes 40 seconds East 100.00 feet; thence South 80 degrees 19 minutes 53 seconds West 122.14 feet; thence along the West line of Section 8 North 00 degrees 00 minutes 39 seconds West 120.00 feet to the point of beginning.

Parcel B:

The North 110 feet of the West 300 feet of the Northwest 1/4 of the Northwest 1/4 of the Northwest 1/4 of the Southwest 1/4 of Section 8, Town 4 North, Range 15 West, City of Holland, County of Allegan, Michigan.

Except part of the Southwest 1/4 of Section 8, Town 4 North, Range 15 West, City of Holland, Allegan County, Michigan, described as beginning at the West 1/4 corner of Section 8 and proceeding thence North 89 degrees 45 minutes 20 seconds East 120.00 feet along the East and West 1/4 line of Section 8; thence South 00 degrees 14 minutes 40 seconds East 100.00 feet; thence South 80 degrees 19 minutes 53 seconds West 122.14 feet; thence along the West line of Section 8 North 00 degrees 00 minutes 19 seconds West 120.00 feet to the point of beginning.

P.P. #53-02-08-300-030

Commitment for Title Insurance Schedule C

LHER 714 PAES 20 RECORDED 2 98 MAR 10 AN 11: 03 Juger & Chitte REGISTER DE TUS DE ALLEGANCONNESSA QUIT-CLAIM DEED This Indenture. Dated this day of: 2/11/98 ENOW ALL MEN BY THESE PRESENTS THAT: PRINCE CORPORATION. A MICHIGAN CORPORATION 1 PRINCE CENTER HOLLAND, MI 49423 HOLLAND, MI 49423 Convey(c) and Quit-Chalme(s) To: PRINCE L.L.C. OF MICHIGAN MUNICH JUMPYUD AAABUJYY JOHDAAYY OF WALSUGAAY I PRINCE CENTER 37 HOLLAND, MI 49423 for the sum of ONE AND 0C/100 DOLLARS ---(\$1.00) the following described premines situated in THE CITY OF HOLLAND, COUNTY OF ALLEGAN AND STATE OF MICHIGAN TO WIT: THIS EXEMPT ACHED LEGAL DESCRIPTION *** THIS INSTRUMENT IS EXEMPT FROM COUNTY TRANSFER TAX PURSUANT TO MCL 207.505 (a). THIS INSTRUMENT IS EXEMPT FROM STATE TRANSFER TAX PURSUANT TO MCL 207.526 (a). SUBJECT TO EASEMENTS, RESERVATIONS, RESTRICTIONS AND LIMITATIONS OF RECORD, IF ANY. Wit: Signed and Sealed FRINCE CORPORATION, A MICHIGAN CORPORATION Brendan J. Di4 BY **Title Office** ITS Secret andle tal 0 Carol A. Starr ė STATE OF MICHIGAN COUNTY OF ALLEGAN 2/11/98 BY STACY LIFOX ON PREPARED BY: MICHICAN PRINCE CORPORATION 1 PRINCE CENTER HOLLAND, MI 49423 OTARY PUBLIC STA ASSISTED BY: THE TITLE OFFICE, INC. PO BOX 205 213 HUBBARD STREET NOTARY PUBLIC UK 1. AVN ALLEGAN, MICHIGAN 49010 WHEN RECORDED RETURN TO Jehnson Contrals on Automofive Systems Go 49200 Halyard De Plymonth, MJ 43170 Attn: B. Dillmann 5953 SKB 031 On)

PART OF THE NORTH 1/2 OF THE SOUTHWEST 1/4 OF SECTION 8, TOWN 4 NORTH, RANGE 15 WEST, DESCRIBED AS BEGINNING AT A POINT ON THE WEST LINE OF SECTION 8 DISTANT SOUTH 01 DEGREE 13' 09" EAST 100 FEET FROM THE WEST 1/4 CORNER OF SECTION 8 AND PROCEEDING NORTH 88 DEGREES 32' 50" EAST 1206 FEET PARALLEL WITH AND 100 FEET SOUTH OF THE EAST AND WEST 1/4 LINE OF SECTION 8; TEHNCE SOUTH ABOUT 550 FEET TO THE NORTHERLY LINE OF AIRPORT PROPERTY; THENCE NORTH 79 DEGREES 37' 54' EAST 10 A POINT ON THE NORTH-SOUTH 1/4 LINE OF SECTION 8 THAT IS SOUTH 01 DEGREE 57' 36' EAST 411.97 FEET FROM THE CENTER POST OF SAID SECTION, THENCE WEST 2640 FEET TO THE WEST LINE OF SECTION 8; THENCE SOUTH 01 DEGREE 57' 36' EAST 411.97 FEET FROM THE CENTER POST OF SAID SECTION, THENCE WEST 2640 FEET TO THE WEST LINE OF SECTION 8; THENCE SOUTH 01 DEGREE 13' 09" EAST 100 FEET TO THE POINT OF BEGINNING, EXCEPT THE NORTH 40 FEET OF THE EAST 1034.54 FEET OF THE SOUTHWEST 1/4 OF SECTION 8. ALSO EXCEPT PART OF THE SOUTHWEST 1/4 OF SECTION 8, TOWN 4 NORTH, RANGE 15 WEST, DESCRIBED AS BEGINNING AT THE WEST 1/4 OF SECTION 8 AND PROCEEDING THENCE NORTH 89 DEGREES 45' 20" EAST 120.00 FEET; THENCE OF SECTION 8; THENCE SOUTH 00 DE TEES 14' 40" EAST 100.00 FEET; THENCE SOUTH 80 DEGREES 19' 53' WEST 122.14 FEET; THENCE ALONG THE WEST LINE OF SECTION 8 NORTH 00 DEGREES 00' 39" WEST 120.00 FEET TO THE POINT OF BEGINNING. P.P. 0302-08-300-030-00 (PART)

Thence North to the East-West 1/4 line

	LIBER 954 FASE 792 DO NOT PUBLISH.
5.	at o'clock M., and recorded in
	Register of Deeds, County, Michigan,
	Uliz Indentiture, Made this 16th day of MAY 1979
	WITNESSETH, That PAUL F. VAN DOMMELEN and CYNTHIA VAN DOMMELEN, husband and wife; and ROBERT A. MANGLITZ and JANET MANGLITZ, husband and wife, ofe/o PAUL F. VAN DOMMELEN, 1537 S. Washington Avenue, Holland, Michigan,
	for the sum of one and NO/100(\$1.00)DOLLAR (AFFidavit Furnished)
505 203	CONVERY AND WARRANT to PRINCE CORPORATION, a Michigan Corporation, of Windcrest Drive, Holland, Michigan,
	the following described lands and premises situated in CITY of HOLLAND County of ALLEGAN and State of Michigan, viz:
Aichigan Plique	The NORTH 110 FEET of the WEST 300 FEET of the NORTHWEST 1/4 of of the NORTHWEST 1/4 of the NORTHWEST 1/4 of the SOUTHWEST 1/4 of SECTION 8, TOWN 4 NORTH, RANGE 15 WEST, CITY OF HOLLAND. COUNTY OF ALLEGAN and STATE OF MICHIGAN;
· · · · · · · · · · · · · · · · · · ·	
Holland.	TAX STAMP affixed aft a recording. Affidavit on file.
Hul	RECEIPTION A RECEI
6	Arichinann All agarbeid A 23 PH 719 A 202000 A 20200 A 2020 A 20200 A 202000 A 202000 A 20200 A 20200 A 20200 A 20200 A 20200 A 20200 A 20200 A 20200 A 20200 A 2020
Title	
the second	henr
Abstract and	Signed in Prosence of Signed on the Date Ant above written
B.	Flast Flynn Faul F. V. Dommelan
Manutu M	John T. Tysse Paul F. Van Donmelen Generation Contractions Contractions
	The same diverse to bargitt
	Norma Barendse Janet Manglitz
	STATE OF MICHIGAN.
	Compare of $d_{1/2}^{-2}$ On this $d_{1/2}^{-2}$ day of $d_{1/2}^{-1/2}$ of $d_{1/2}^{-1/2}$
	EVENTHIA VAN DOMMELEN, HUSDAHO AND WILD, CHAT
PAR AL A	huisband and wife, to me known to be the same person s described in and who executed the within instrument, who acknow- ledged the same to be their free act and deed.
La' N	solical lepart
	My commission expires John P. Tysse County, Michigan.
AL IN	I Horeby Corelfy that there are no Tax Lieux or Titles held by the State or any individual against the within description, and all Taxes on some are laid for five years previous to tak date of this instrument, as appears by the records in my office. This certificate dees not apply on taxes, if any, now is precess of collection.
	and have one with all plan in one in precess of collection. PREPARED BY: FIGURE 011 101 101 101 101 101 101 101 101 10
	Auras 2 Law Date Owned Wichigan
	1) [15] Weln County Treasurer,
A AND	
. Constant	
ALL ALL	
And Street Street	
A SALE OF A	
1. S.	

1431 PAGE 217

QUIT-CLAIM DEEL 15th day of THIS INDENTURE, Made this

1982.

MITNESSETH, That Prince Corporation, a Michigan Corporation of Windcres: Drive, Holland, Michigan, (hereinafter referred to as "Grantor") for the sum of One (\$1.00) Dollar and other good and valuable consideration, conveys, transfers, dedicates, and quit-claims to the City of Holland, a Municipal Corporation of Ottawa and Allegan Counties, Michigan 49423 (hereinafter referred to as the "Grantee") the following described lands and premises situated in the City of Holland, County of Allegan, State of Michigan, which are legally described as:

Part of the Southwest & of Section 8, Town 4 North, Range 15 West, City of Holland, Allegan County, Michigan, described as beginning at the West & corner of Section 8 and proceeding thence North 89 degrees 45 minutes 20 seconds East 120.00 feet along the East & West & line of Section 8; thence South 00 degrees 14 minutes 40 seconds East 100.00 feet; thence South 80 degrees 19 minutes 53 seconds West 122.14 feet; thence along the West line of Section 8 North 00 degrees 00 minutes 39 seconds West 120.00 feet to the point of ba-ginning, containing 0.16 acres except any part taken, used or deeded for road purposes.

This deed is exempt from Michigan Real Estate Transfer Taxes pursuant to MSA 7.456 (5) (A).

Said premises shall be used by Grantee solely for street, roadway, and right-of-way purposes and uses accessory and incidental thereto. Grantee may also use the above described premises for purposes of utility installations, including but not limited to, water, sewer, electrical, and storm sewer.

WITNESSES:

PRINCE CORPORATION U [ge]

Its President

OP GUN,

1 1431 PAGE 218

-2-

STATE OF MICHIGAN)) ss. County of Ottawa)

The foregoing instrument was acknowledged before me by John Spoelhof, President of Prince Corporation, a Michigan Corporation



Prepared by: Andrew J. Mulder Cunningham Dolman. PC 321 Settlers Rd. Holland, MI 49423

LINER 1073 TALL 683

OCT 2 9 1984 PRINCE CORP.

11-

il in

RECEIVED

GRANT OF UTILITY EASEMENT AND RIGHT OF WAY

1984 , THIS INDENTURE, made this 6th day of November by and between Prince Corporation, a Michigan Corporation of Windcrest Drive, Holland, Mici igan

hereinafter referred to as "Grantor", and CITY OF HOLLAND, a municipal corporation of Ottawa and Allegan Counties, Michigan, hereinafter called "Grantee". WHEREAS, Grantor disires to convey and Grantee desires to purchase a

right of way and utility easement on property hereinafter described. Wherefore, for and in consideration of the mutual promises contained

herein, the payment of _____ one (\$1.00) dollar and other good and valuable consideration, the receipt of which is hereby acknowledged, Grantor hereby grants, bargains, sells, conveys, and warrants to Grantee a right of way and utility easement for purposes hereinafter described, over, across, and under the following legally described property, to-wil:

Part of the SW 1/4, Section 8, T4N, R15W, City of Holland, Allegan County, Michigan.

SAID EASEMENT AND RIGHT OF WAY BEING LOCATED ON PART OF THE ABOVE HENTIONED

PARCEL AND SAID EASEMENT AND RIGHT OF WAY BEING DESCRIBED AS FOLLOWS:

PARCEL AND SAID EASEMENT AND RIGHT OF WAY BEING DESCRIBED AS FOLLOWS: Description of the Centerline of a 30 foot Wide Underground Utilities Easement: That part of the SW 1/4, Section 8, T4N, RISW, City of Holland, Allegan County, Michigan, described as: Commencing at the SW corner of Section 8; thence N193109W1 1940.88 feet along the West line of Section 8; thence R8946'51"E. N193109W1 1940.88 feet along the West line of Section 8; thence R8946'51"E. N193109W1 1940.88 feet along the West line of Section 8; thence R8946'51"E ill.87 feet; N88°46'51"E 700.0 feet to Reference Point "A"; thence N88°46'51"E ill.87 feet; thence N79°44'15"E 392.0 feet to Reference Point "B"; thence N79°44'15"E 365.42 thence N79°44'15"E 30.0 feet to the place of ending of the centerline of said 30 foot wide strip of land. ALSO a 10 foot wide strip of land described as: EEGINNING at her 3: described Reference Point "A"; thence S79°42'15"E 360.0 feet; thence S26°43': 30.0 feet; thence S63°17'H 10.0 feet to the place of ending of the centerline of said 10 foot wide strip of land. ALSO a 10 foot wide strip of land described as: BEGINNING at above described Reference Point "B"; thence S10°00'E 82.54 feet; thence S80°00'N 0.0 feet to the place of ending of the centerline of a 10 foot wid. strip of land.

÷.,

Soid legally described easement area shall be herewfter referred to as the "Premises".

1. The grant of said easement shall be for the following purposes:

-2-

A. To construct and establish utility services which may include a sanitary sever and water service, through, across, and under the premises.

B. To operate, inspect, and maintain the equipment and facilities used to construct the utilities indicated in paragraph 1 (A) located on or under the premises.

C. To repair, locate, and add any additional equipment necessary to fulfill the necessary and incidental purposes hereunder.

2. As an incident to and in conjunction with the grant of this casement, Grantor hereby grants to Grantee the right of ingress and egrees to and over the premises for the purpose of doing anything necessary, useful, or convenient for the enjoyment of the utility easement herein granted and together with all other rights, casements, privileges, and appurtenances to the premises which may be necessary for the full enjoyment of the rights granted herein.

3. Grantee hereby covenants and agrees that any buildings, structures, or fences required to be removed or demolished to fulfill the purposes granted hereunder shall be removed or demolished at the sole expense of the Grantee.

4. Grantee shall have the right during the construction of the public improvement within the premises to place, deposit, or stove equipment and material within a reasonable proximity of the premises. Grantee hereby covenants and agrees that Grantee will restore the premises affected by the placement of equipment and material necessitated by construction in its natural condition as may be reasonably practicable under the circumstances upon the completion of this construction. Grantee hereby agrees that all costs to restore these premises to their natural condition shall be the sole expense of the Grantee. Nothing contained herein shall be construed to prevent the Grantee from establishing equipment on the premises for the full enjoyment of the rights and privileges granted-herein, provided any perminent structure is approved by the Grantor. This persgraph shall also apply to any future repair or maintenance work.

LIBER 1073 FACE 685

5. Grantor hereby covenants and agrees that no building, structure, fence, or other fixture shall be placed on the premises without the express written consent of the Grantee, which will not be unreasonably withheld.

-3-

.

6. This easement shall be binding on the Grantor, their successors, and shall run with the land. Nonuse or limited use of the easement granted herein shall not cause a termination of the rights granted hereunder.

IN WITNESS WHEREOF, the Grantor and Grantee have set their hands and seals on the date first noted above.

GRANTORS -Prince Corporation Witnesses: Collar De hime Edgar D. Prince, Chairman William Goebel She Klo in the Walter T. Jones, Assistant Secretary GRANTEE: Witnesses: City of Holland 00 William Sikke Slooter By Donald W. Haran Schippe E. De Graaf 414 STATE OF MICHIGAN) 65. On this <u>5th</u> day of <u>November</u>, 19 <u>84</u>, before me, a notary public in and for said, <u>appeared Edga</u> D. Prince and Walter T. Jones, to me personally known, who, being by me obly sourn, did each for himself say that he is, respectively, the Charman and Assistant Secretary for the Prince Corporation of Holland Michigan, the seal affixed to the said instrument is the corporate seal of the said corporation by authority of its Board, and said Edgar D. Frince and Ralter T. Jones acknowledged that said instrument is the free act of said corporation. County of Ottawa) adit Carol Var he Notary Public, Manual County, Notary Public, Milling County, Michigan 11/34/85 11/30/85 My commission explres: ANNING SUPPOR

1.

STATE OF MICHIGAN)) ss. County of Ottawa)

On this $\frac{2}{3}$ day of <u>November</u>, 19.8%, before me, a notary public in and for said county, appeared William Sikkel and Donald W. Schipper, to me personally known, who, being by me duly sworn, did each for himself say that he is, respectively, the Mayor and City Clark for the City of Holland, the corporation named herein, and which executed the within instrument, and that the seal affixed to the said instrument is the corporate seal of the said corporation, and that the said instrument was signed and sealed on behalf of the said corporation by authority of its Council, and said William Sikkel and Donald W. Schipper acknowledged that said instrument is the free act of said corporation.

-4-

Notary Public, <u>Allegans</u> County, Michigan

My commission expires: April 24,1485

JERRY VAR SLOOTEN Notary Fublic, escapar Corety, Mich. Acting to Science County, Statistican My commission applies Act d Sciences

This document prepared by: Exxel Engineering 3959 Clay, S. W. Wyoming, MI 49509

6000-61

RECEIVED OCT 2 º 1984 PRINCE CORP.

		*
	Retained for record dia	
	People of State of Michigan. For and in consideration of the sum af. Fifteen and ho/100	7
I	residet whereof is bereisy confessed and acknowledged, (1) (We) Alle Dolleged and wife, Marris Cornilla Post, Morrigansen do hereby release and convey to the People of the Saste of Michigan, an easement for highway purposes in, over, and upon, the following described purchas of tend, and manufactures of the same of t	
	A strip of land 50 ft. in width, lying E of and adjacent to the center line of US-31 as now. Surveyed over and across the M 20 acres of the SW 1/4 of Sec. 8, T4N, R 15W, Fillmore Tep., Allegan Un. Mich. excepting therefrom the right of way of the existing highway. Said parcel contains 0.13 acres more or less.	
	.13 acre land © \$80.00 per acre \$10.40	
	10 rods fence @ \$.50 per rod	
•		~
	greation	
M.	tica or maintenance at the real, in which case and at which time, they will be moved a reasonable dustined below to the instant and the second	
1845) 2014 - 1 2014 - 1	tica or maintenance of the read, in which case and at which time, they wint be moved a reasonance duction to the advance of the second property, and left in as good consistions as previous to moving of the read, includes a release of any maintenance of the read, includes a release of any maintenance of the read, includes a release of any maintenance of the read, includes the consent of the grantors to the read variable for favor and the read variable of favor and the read variable of the second read variable of the second read variable of the source of the read, and the read variable of the read variable of the read variable of the source of the read variable to favor and the read variable of the source of the read of a such resonant of the read variable of the source of the read, in the read variable of the source of the read, in the read variable of the re	
	the one of the abring property, and its near and at which time, they wint to move a reasonance does to the reasonance of	
	the owner of the abult grouperty, and left in as good constitutes are visible to find the owner of the intervision of the state of the	
	the owner of the shall property, and this as good containing a provide the source of the contained of the source o	
	the owner of the abuilty grouperty, and left is as godd consistions as previous to moving of the internet of the internet of the abuilty appropring of the internet of the internet of the abuilty appropring of the internet of the abuilty appropring of the internet of the internet of the abuilty appropring of the internet of the	
	the car of the abring property, and it is as and at which time, they will be more is reasonable using to understart of the reasonable in the start of the abring property. and the is as and it which time, they will be more incidential to the abring, draining, and improving of the more of the source of the reasonable begin to reasonable to the abring draining of any present of the local incidential to the present of the reasonable to the source of the reasonable to a source the source of the reasonable to a source of the highway, are to be preserved and able not be removed of such reasonable to first and expression which did the local source of the source of	
	the our of the bring property, and it is as set at which time, tay will be more a reasonant of the tring. Any finite transmission of the reasonant of the reaso	
	The de maniferment of the read, printer case and at which line, line your removes its manifer which a discrete the same and the location thereof in, over, and upon the land hereby granted. The convergence isolation thereof in, over, and upon the land hereby granted. and the location thereof in, over, and upon the land hereby granted. and maintenance of the read, further torice of and the land hereby granted to the hereby state of the hereby state of the same to be preserved and shall one be removed or distributed to the granter. The convergence isolation thereof in, over, and part of these suitable of the hereby state of the land hereby granted. The convergence isolation thereof in, over, and part of these suitable of the hereby state of the same state of the read of the read of a distributed of the printer of one network of a distributed of the printer of the same state of the read o	
	the control of the read, in which case and it which may, they will be moved. The control of the number of the read, in which may the difference incidential to the altering, widening, draining, and improving of the control of the local on the construction and the land hereby pranted. The convergence alto be incident the construction, maintenance or use of the figure value all and the removal of such trees, shrubs, and vegetation as may be necessary in the construction and an interaction of the tread, further solice of such the land hereby preased, writed, it herein understood and greed that all existing the removal of such trees, shrubs, and vegetation as in set on the removal of such trees and the the construction. The convergence all the construction, maintenance or use of the highway, are to be waiter with the construction. The mathematical and the maintenance or use of the highway, are to be waiter with the construction. The mathematical state of the removal of such trees and the term to be a prevent of the trees and the term to the there waiter the term the term of the removal of such trees and the term term of the removal of such trees and the term term of the removal of such trees and the term term of the removal of such trees and the term term of the removal of such trees and the term term of the removal of such trees and the term term of the removal of such trees and the term of the removal of such trees and the term term of the removal of such trees and the term of the removal of such trees and the term of the removal of such trees and the term of the removal of such trees and the term of the removal of such trees and the term of the removal of such trees and the term of the removal of such trees and the removal of such trees and the term of the removal of such trees and the removal of such trees and term of the removal of such trees and the such trees and tere the removal of such tre	

USER 1108 PAGE 240

GRANT OF UTILITY EASEMENT

THIS INDENTURE, made this <u>21st</u> day of <u>February</u>, 1986, by and between PRINCE CORPORATION, a Michigan Corporation of 700 Waverly Road, Holland, Michigan, hereinafter called "Grantor", and the CITY OF HOLLAND, a Municipal Corporation of Ottawa County and Allegan County, State of Michigan, bereinafter called "Grantee".

WHEREAS, Grantor desires to convey and Grantee desires to purchase a right-of-way and ensement for electrical utility service on property hereinafter legally described.

Wherefore, for and in consideration of the sum of one (\$1.00) dollar and other good and valuable consideration, the receipt of which Grantor hereby acknowledges, Grantor hereby grants, bargains, sells, conveys, and warrants to Grantee a right-of-way and utility easement for purposes hereinafter described under the following described property, to-wit:

Description of the Centerline of a 10' Wide Underground Utilities Easement for an Underground Electric Line:

That part of the SW 1/4, Section 8, T4N, R15W, City of Holland, Allegan County, Michigan, described as: Commencing at the SW corner of Section 8; thence N1°13'09"W 1960.88 feet along the West line of Section 8; thence N86° 46'51"E 55.08 feet to the Easterly R.O.W. line of Washington Avenue (120 feet wide) and the PLACE OF BECINNING of the centerline of a 10 foot wide strip of land; thence N86° 46'51"E 810.34 feet; thence N 79° 44'15"E 425.0 feet to the place of ending of the centerline of a 10 foot wide strip of land.

Said legally described property shall be hereinafter referred to as "the premises".

1. The grant of said easement shall be for the following purpose

-1-

or purposes:

(a) To construct and establish electrical utility service

in paragraph 1(a) located on or under the premises;

RECEIVED

FEB 1 9 1986

PRINCE CORP.

through and under the premises;

RECORDER(b) To operate, inspect and maintain the equipment described

1896 APR - 9 11: 47 Jaynes II Ebitti

REGISTER OF DEEDS ALLEGAR COUNTY MICH

the Church C. Hail Howing 44423

LIBER 1108 PAGE 241

and the second s

- (c) To repair, relocate, or add any additional equipment necessary to fulfill the necessary and incidental purposes hereunder.
- (d) To restore the premises after construction or repair to at least its condition prior to such construction or repair.

2. As incident to and in conjunction with the grant of this easement, Grantor hereby grants to Grantee the right of ingress and egress to and over the premises for the purpose of doing anything necessary, useful, or convenient for the enjoyment of the easement herein granted and together with all other rights, easements, privileges, and appurtenances to the premises which may be necessary for the full injoyment of the rights granted herein.

3. Grantee shall have the right during the construction of the public improvement within the premises to place, deposit, or store equipment and material within a reasonable proximity of the premises. At its sole expense, Jrantee agrees that it will restore the premises effected by the placement of equipment and material necessitated by construction in its natural condition as may be reasonably practicable under the circumstances upon the completion of this construction. Nothing contained herein shall be construed to prevent the Grantee from establishing equipment on the premises for the full enjoyment of the rights and privileges granted herein, provided any above-ground improvements such as a building or substantive electrical structure must be approved by the Grantor, which approval will not be withheld unreasonably. This paragraph shall also apply to any future repair or maintenance work.

4. Grantor agrees that no building, structure, fence, signs, shrubbery, ditches, roadways, sidewalks, or lighting shall be placed on the premises without the express written concent of the Grantee, which will not be withheld unreasonably.

5. This easement shall be binding on the Grantor, its successors, or assigns and shall run with the land. After initial construction, non-use or

-2-

RECEIVED FEB 1 9 1986 PRINCE CORP. õ

LISER 1108 PACE 242

limited use of the easement herein granted shall not cause a termination of the rights granted hereunder.

IN WITNESS WHEREOF, the Grantor and Grantes have set their hands and seals on the date first noted above.

GRANTOR : Witnesses: Prince Ø Bv: Edgar Cnairman SKall By om Walter Assista Secretary T. Jones, Compagner

STATE OF MICHIGAN) 58. COUNTY OF OTTAWA)

1986, before me, a notary On this 215 day of public in and for said County, appeared Edgar D. Prince and Walter T. Jones, to me personally known, who, being by me duly sworn, did each for himself say that he is, respectively, the Chairman and Assistant Secretary for the Prince Corporation of Holland, Michigan, the seal affixed to the said instrument is the corporate seal of the said Corporation, and that the said instrument was signed and sealed on behalf of the said Corporation by authority of its Board, and said Edgar D. Prince and Walter T. Jones acknowledge that said instrument

-3-

is the free. Set preaid Corporation. INC 20 100 AL LANDON DA 101+2 n' NO

DONNA LAMPEN Notary Public, Otherwa Count enuiros 11-15-09 My Notary Public unty, Michigan My commission expire 8

Witnesses:

J. Van Slooten

GRANTEE : City of Holland Bv By: RECENTED

FEB 1 9 1986 PRINCE CORP.

LIBER 1072 FACE 35

CONVEYANCE OF RIGHT OF WAY

This Indenture, made this 6th day of November , 1984, between

1

Prince Corporation P. O. Box 919C Holland, Michigan 49423

hereirafter

111 Juli 2011 11 53 AM 201

called Grantor, and the Michigan Power Company, a Michigan Corporation, with General Offices at Three Rivers, Michigan, hereinafter called the Grantee, Witnesseth:

That in consideration of the payment of one and no/100 dollars (\$1.00) and other consideration from the Grantee to the Grantor, receipt of which is hereby acknowledged, the Grantor does hereby grant, convey and warrant to the Grantee, its successors or assigns, easement of right of way, including the right and authority to construct, operate, connect to, and maintain a pipe line carrying natural gas, together with the necessary equipment below and above ground, to meet all safety regulations, across and upon the following described premises, to wit:

> A ten (10) foot wide strip or parcel of land for right-of-way purposes with the centerline of said gas main as constructed to be deemed conclusively as the route and centerline of rightof-way and easement across and upon the following described premises: Property owned by Prince Corporation situated in the North 1/2 of the Southwest 1/4 of Section 8, Fillmore Township, T4N-R15W, Holland City, Allegan County, Michigan, and as shown on attachment marked as Exhibit "A" being a part of hereto, and Exhibit "B" being a part of hereto.

keep the above described area free of any permanent structure, so giving the

Grantee full access to the described area.

The Grantor grants to the Grantee, its successors or assigns, agents or employees, the right, priviledge and authority to enter upon said land and appurtenances thereto, for the said purpose, to properly maintain, adjust, connect to and operate said gas installation. The Grantor or successor, shall

LIDER 1072 FACE 38

The Grantee shall repair driveways, replace portions of lawns or fences which may be damaged by such construction on said land or which is a direct result of the exercise of the rights herein granted, unless such damage is included in the original payment and is so noted.

In Witness Whereof, this instrument is signed, sealed and delivered by Grantor on the day and year first written above. Witnesses: For: PELNCE_CORPORTION

SS.

William Boul 2 Nor 24. Judith Van Klompenberg

1 P. Line in Edgar Prince, Chairman

dino? ADA Walter T. Jones, Assistant Secretary

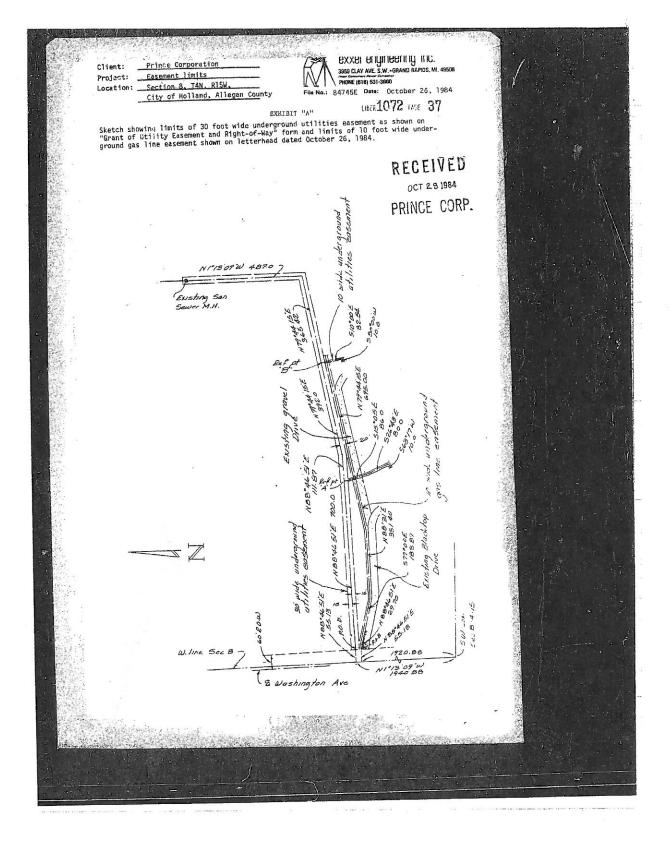
STATE OF MICHIGAN COUNTY OF Ottawa

On this <u>6th day of November</u>, in the year of our Lord one thousand nine hundred and <u>sighty-four</u>, before me, a <u>Notary</u> <u>Public</u> in and for said County appeared <u>Edgar D. Prince and</u> <u>Walter T. Jones</u> to me personally known, who, being by me duly sworn, did <u>themselves</u> say that <u>they were</u> the <u>Chairman and Assistant Secretaryof</u> <u>Prince Corporation</u> , the corporation named in and which executed the within instrument, and that the seal affixed to said instrument is the corporate seal of said corporation, and that said instrument was signed and sealed in behalf of said corporation by authority of its board of <u>Edgar D. Prince</u>, Assistant Sec.acknowledged said instrument to be the free act and deed of said corporation.

Prepared by: Gene Dunnington R/W Department-Gas Division Michigan Power Company P. O. Box 367 Three Rivers, Michigan 49093

Deraich Corol Vanklemarcher

Notary Public, Mitaura County My Commission Expires Notary Public, Charact County, MI My Commission Expluse New 30, 1005



ieerinc eny ind CRAND RAPIOS, WICHIGAN 49508

PHONE 616-531 3660

LIBER 1072 FATE 38

RECEIVED OCT 2 9 1984 PRINCE CORP.

EXHIBIT "B"

File No. 84745E October 26, 1984 Re: Prince Corporation

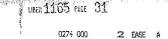
Description of the Centerline of a 10 Foot Wide Under-ground Gas Line Easement: That part of the SW 1/4, Section 8, T4N, R15W, City of Holland, Allegan County, Michigan, described as: OgYW 1920.88 feet along the West line of Section 8; thence N°13' 09'W 1920.88 feet along the West line of Section 8; thence N80°46'51"E 55.18 feet to the Easterly R.O.W. line of Yashington Avenue (120 feet wide) and the PLACE OF BEGINNING of the centerline of a 10 foot wide strip of land; thence N80°46'51"E 29.70 feet; thence 577°00'E 183.89 feet; thence N80°31'E 331.40 feet; thence N79° 44'15"E 695.00 feet to the place of ending of the centerline of a 10 foot wide strip of land.

ENGINEERS / SURVEYORS / PLANNERS ema. A.L.S. + Donaul, Herrema P.L.S. + - Erc P. Univert P.L.S. + Vaulice / Huse

RODONE VARLAN ALS

BVL:mlg

PESPCP Dougram W Bo Dougram J Starsonourg PE



3 22

28.00

ASSIGNMENT OF GAS EASEMENT RIGHTS

MICHIGAN POWER COMPANY, (formerly Michigan Gas & Electric Company), a Hichigan corporation, 100 Main Street, P. O. Box 367, Three Rivers. Michigan 49093, for and in consideration of the sum of One Dollar (\$1.00) and other valuable consideration, the receipt of which is hereby acknowledged, hereby ASSIGNS AND CONVEYS to MICHIGAN GAS COMPANY, a Michigan corporation, its successors or assigns, 100 Main Street, Three Rivers, Michigan 49093, all of its right, title and interest, as Grantee in all gas easements and rights-of-way located in Allegan County, Michigan, including, but-not limited to the following as listed on Exhibit "A" attached hereto and incorporated herein by reference, and SUBJECT TO the terms thereof.

IN WITNESS WHEREOF, Michigan Power Company, a Michigan corporation, has caused this Assignment of Gas Easement Rights to be executed and its corporate seal to be hereunto affixed as of the 31st day of August, 1987.

MICHIGAN POWER COMPANY

ce P

Its Secretary 1 p

idento

LAR

11-719E CUMMINSS

Signed in the Presence of: <u>Fillian B. Mas dea</u> Dausa Louisa A. Louis

Mich. Gas B. P.D. BOK Had

(CORPORATE SEAL) Correction

1 RUSS

16.75 LIEFE 1165 PAGE 32 STATE OF OHIO 55 COUNTY OF FRANKLIN) On this alouth day August, 1987, before me, a Notary Public in and for said County and State, personally appeared G. P. Maloney and John F. Dilorenzo, Jr., known to me to be the Vice President and Secretary respectively of Michigan Power Company, and acknowledge the execution of the foregoing Assignment of Gas - 行. Easement Rights for an on behalf of said corporation and by its **L** ())))) authority. <u>Jellion B. Maseden</u> Lillian B. Masdea, Notary Public State of Ohio My commission expires: October 31, 1991 1:07 Moraky SEAL) Sands Instrument prepared by: Sands J. Mollison, Lawyer Feddman & Mollison, P.C. 4 South Lincoln Avenue Niles, Michigan 49120 Page 2 of 2 -

清 RIGHT OF WAY CONVEYANCE OR CAS EASEMENT

1

c) Holland

****	ta e e	ALLEGAN	COUNTY		LIBER 1165 FAGE 33
			Volume		\$
	Grantor	Date	or Liber	Page	Brief Description
	<u>i</u>	· · · ·			
	Gerald L. and Beatrice M. Klein (C)	4/19/62	655	275	WNW Ł, Sec. 4. Fillmore Twp., Allegen County
8	Paul and Margaret Baker	4/20/62	655 ·		*NW 1, Sec. 4, Fillmore Twp., Allegan County
	Paul and Margaret Baker and Percy and Adeline Alenhuis 40	4/20/62	655	271	*NW ≿, Sec. 4, Fillmore Twp, Allegan County
	Poul and Margaret Baker end Rercy and Adeline Menhuis	4/20/62	655	275	*NW 1, Sec. 4, Fillmore Twp., Allegar County
	Justin H. and Cornelia Heiste and Western Theological Seminary (^{C)}	9/14/67	739	77	*SE 1, Sec. 6, Fillmore Twp., Allega- County
	Justin H. and Cornelia Heiste (C)	7/24/67	739	79	★SE 1, Sec. 6, Fillmore Twp., Allegar County
	Hubert Hofmeyer (C)	7/31/67	739	81	*SE 코, Sac. 6, Fillmore Twp., Allegan County
	Holland Economic Development Corporation	10/ 2/74	· 857	761	해외 쇼, Sec. 9, .Fillmore Twp., Allegen County
	Ploneer Village Condo's	2/28/84	1054	219	Pioneer Vill. on 33rd St.
	Central Willage Condo's	7/19/83	· 1043	483	Sec. 5
	Gandlelight Manor	7/18/83	1043	485	Lincoln & 48th St.
	Tysse & Boeve Ptnshp.	7/15/85	1088	464	N.E. Cor. Central & 48th St. Sec. 5
K	Prince Corp.	11/6/84	1072	35	Sec. 8 W. of Airport
	A. c. C. Bompany	5/30/86	1112	707	On S. Washington Ave. North of the Oil Can
	A, & C. Company	5/16/86	1112	705	S.W. 1/4 Sec. 5

. .

	Liber 2	10	nga mana se sa		
described as	County of Allegan, Townshi		2	e fully	
Telephone Co. to pay for	of N. 5 A. SW $\frac{1}{2}$ Section 6 any damage \tilde{a} > by said of	· ·	r voles or conduit to 1	e located	
more particularly as foll	int South of barn to rear		I a mar mar a company		
IT IS FURTHER unders trim from time to time an least thirty-six inches a	tood that the Elchigan Be W and all trees along sal and the right to permit th	11 Telephone Compa d ilme s, as to ko he attachments of a	iny is hereby given the en the wires and cabes ind/or carry in conduit	right to cleared at the wires	
and cables of any other c The grantor hereby which in the judgment of	covenants that no wires 1 the grantee, will interfe	ines will be erect	ed or permitted on said	and that	
and the second sec	reby colared to be aloui		An	· · · · · · · · · · · · · · · · · · ·	D
IN WITHESS WHEREOF,	We have is r unto set our	hand and seal this		1930.	
WITNESSES: <u>E.F. Bar</u> C.A. Pet		· · · · · · · · · · · · · · · · · · ·	George Genzink Raggie Genzink	\pm	
STATE OF MICHIGAN			i se se s e s e se		
OCUNTY IT ALLEDAN	and the second s	ary, 1.30, before	me, the succriber, a	lotery	
Public in and for said Co ye sons named in and who ecuted the same as their :	executed the within inctr	ument as vendor un	d acknowledged that th	ey ex-	
My commission expires June 7th, 1932.		tary	E.S. Harber, Motary For Kens County, Acting in Allegan County	<u>uoli</u> c	
	3	r .1	Acting in Allegan Count	en e	-
VRIGHT CF WAY		ceived for Record	the 13th day of Earch a	T 8 AM. 1930	
Alle De Weerd and Wife to			Dept. Re	ister	
Mic.igan Beil felephone C	o.				
and appurtenances upon, as terest in the County of Al manual and the County of Al Baid line of poles or cond North & South East of barn	Sross, over and/or under cross, over and/or under liegan, Townghip of Filmo ction & duit to be located more p a & house. Telephone Co.	, cabes, conduits, the property which re, State of Michi articularly as fol	gan, and more fully des	r fixtures have an in- cribed as	
and appurtenances upon, an terest in the County of Al 	Disisting of poles, wires pross, over and/or under liegan, Township of Filmo stion 8 duit to be located more p a & house. Telephone Co. and the Lichig and that the Lichig and that right to cermit	, capes, conduits, the projectly which re, State of Michi articularly as fol to pay for all ds an Beil felephone said line so as to the attachments of	guys, and oth , we own or in which we gan, and more fully den lows: The poles apprimages done to crops or Company is hereby given keep the wires and cal	r fixtures have an in- corified as minately property the right les cleared	
and appurtenances upon, an terest in the County of Al main 20 A/ H ² SW ² Sec said line of poles or cond Horth & South East of bar by said company. It' IS FURTHER up to trim from time to time at least thirty-six inches wires and cables of any of The grantor here	Disisting of poles, wires pross, over and/or under liegan, Township of Filmo stion 8 duit to be located more p a & house. Telephone Co. and the Lichig and that the Lichig and that right to cermit	, capes, conduits, the projectly which re, State of Michi articularly as fol to pay for all ds an Beil felephone said line so as to the attachments c a lines will be er	guys, and orbit, we own or in which we gan, and more fully den lows: The poles appri- mages done to crops or Upmpany is hereby given keep the wires and cal f and/or carry in condu- acted or permitted on s	r fixtures have an in- crihed as wimately property the right cles cleared if the aid property	
and appurtenances upon, at terest in the County of Al main and the south Seat of bar by said company. I'' IS FURTHER up to trim from time to time at least thirty-six inches wires and cables of any of The grantor here which in the judgment of THIS ADREEMENT i	Disisting of poles, wires pross, over and/or under liegan, Township of Filmo ction & duit to be located more p a & house. Telephone Co. and and all trees along s and the right to permit ther company. "by covenants that no wire t the grantes, will inter is hereby declared to be	, capes, conduits, the projectly which re, State of Michi articularly as fol to pay for all ds an Beil felephone said line so as to the attachments of a lines will be er fere with its serv conding upon the h	guys, and norses and oth- we own or in which we gan, and more fully de- lows: The poles appri- mages done to crops or Uppany is hereby given keep the wires and cal f and/or carry in condi- acted or permitted on s ice or enfanger its lin- eirs successors sud as	r fixtures have an in- marined as wimately property to the right les cleared if the aid property es and that signs of	
and appurtenances upon, at terest in the County of Al "	Insisting of poles, wires pross, over and/or under liegan, Township of Filmo stion 8 duit to be located more p $a \\ h$ house. Telephone Co. Inderstood that the Lichig and and all trees along s and the right to permit ther sommeny. The grantee, will inter-	, capes, conduits, the projectly which re, State of Michi articularly as fol to pay for all ds an Beil felephone said line so as to the attachments of a lines will be er fere with its serv solding upon the h	guys, and norse and oth- we own or in which we gan, and more fully den- lows: The poles appri- mages done to crops or Company is hereby giver keep the wires and cal f and/ov carry in condu- acted or permitted on s ice or enfanger its lin- eirs successors and as	r fixtures have an in- marined as wimately property i the right les cleared if the sid property es and that signs of	
and appurtenances upon, an terest in the County of Al . 20 4/ H ² SW# Sec said line of poles or con Horth & South East of barn by said company. I' IS FURTHER un to trim from time to time with the from time to time wires and cables of any of The grantor here which in the judgment of THIS ADREEMENT if the parties hereto. IN WITNESS WHERE WITNESSES:	Disisting of poles, wires pross, over and/or under liegan, Township of Filmo duit to be located more p a & house. Telephone Go. Addrestood that the Lichig and the right to permit ther company. The grantes that no wirk f the grantee, will inter is hereby declared to be 3007. We have bereunts set	, capes, conducts, the projectly which articularly as fol to pay for all de an Beil felephone said line so as to the attachments of a lines will be er fere with its serv oinding upon the h our hand and seal	guys, and norse and oth- we own or in which we gan, and more fully den- lows: The poles appri- mages done to crops or Company is hereby giver keep the wires and cal f and/ov carry in condu- acted or permitted on s ice or enfanger its lin- eirs successors and as	r fixtures have an in- marined as wimately property i the right les cleared if the sid property es and that signs of	•
and appurtenances upon, an terest in the Bounty of Al 	Disisting of poles, wires pross, over and/or under liegan, Township of Filmo duit to be located more p a & house. Telephone Go. Addrestood that the Lichig and the right to permit ther company. The grantes that no wirk f the grantee, will inter is hereby declared to be 3007. We have bereunts set	, capes, conducts, the projectly which articularly as fol to pay for all de an Beil felephone said line so as to the attachments of a lines will be er fere with its serv oinding upon the h our hand and seal	guys, and norors and oth- iwe own or in which we gan, and more fully der lows: The poles appri- mages done to crops or Company is hereby given keep the wires and cal f and/or carry in condi- ected or permitted on s ice or enfanger its lin- eirs successors suid as this 24th day : febru Alle De Weerd	r fixtures have an in- marined as wimately property i the right les cleared if the sid property es and that signs of	0
and appurtenances upon, an terest in the County of Al N. 20 4/ M ² SW ² Sec said line of noles or com North & South East of barr by said company. I'' IS FURTHER up to trim from time to time at least thirty-six inches wires and cables of any of The grantor hare which in the judgment of THIS ADREEMENT if the parties hereto. IN WITNESS WHERE WITNESSES: E. F. Ba C.A. Per STATE OF MICHIGAN COUNTY OF ALLEGAN STATE DE WICHIGAN STATE DE WICHIGAN STATE DE WICHIGAN STATE DE WICHIGAN	Substitute of poles, wires pross, over and/or under liegan, Township of Filmo stion 8 duit to be located more p a k house. Telephone Go. Inderstood that the Lichig and the right to persit ther sompany. by covenants that no wire the grantee, will inter is hereby declared to be BOF, We have bereunto set berson BO on this 24th day No ary Fublic is thown to be he persons m that they exceuted the set	, capes, conduits, the projectly which articularly as fol to pay for all de an Beil felephone said line so as to the attachments of a lines will be er fere with its serv oinding upon the h our hand and seal	guys, and norse and oth- we own or in which we gan, and more fully den- laws: The poles appri- mages done to crops or Company is hereby given keep the wires and cal f and/or carry in condu- acted or permitted on s ice or enfanger its lin- eirs successors sud as this 24th day of febru- Alle De Weerd Marie De Weerd O, before me, the subso- nty, personally appears	r fixtures have an in- marined as wrimately property the right bles cleared tit the aid property es and that signs of ary, 1950.	
and appurtenances upon, at terest in the County of Al Market South East of bar- Bard Least of south Seat of bar- by said company. It's IS FURTHER up to trim from time to time at least thirty-six inches which in the judgment of The grantor here which in the judgment of THIS ADPREMENT i the parties hereto. IN WITNESS WHERE WITNESSES: E. F. BE G.A. Yet STATE OF MICHIGAN STATE OF MICHIGAN STATE OF MICHIGAN STATE OF MICHIGAN STATE OF MICHIGAN STATE OF MICHIGAN	Substitute of poles, wires pross, over and/or under liegan, Township of Filmo stion 8 duit to be located more p a & house. Telephone Go. Adderstood that the Lichig and the right to germit ther company. Add to be light to germit ther company. Sof, We have bereunts set abber terson 3. On this 24th day be able sons mithat they exceuted the sons that they exceuted the sons add. ()	, capes, conducts, the projectly which re, State of Michi articularly as fol to pay for all de an Beil felephone said line so as to the attachments of a lines will be er fere with its serv oinding upon the h our hand and seal	guys, and norse and oth- we own or in which we gan, and more fully den- laws: The poles appri- mages done to crops or Company is hereby given keep the wires and cal f and/or carry in condu- acted or permitted on s ice or enfanger its lin- eirs successors sud as this 24th day of febru- Alle De Weerd Marie De Weerd O, before me, the subso- nty, personally appears	r fixtures have an in- carlied as wrimately property in the right bles cleared if the aid property es and that signs of ary, 1950.	
and appurtenances upon, an terest in the County of Al Market South East of barry Horth & South East of barry by said company. I'' IS FURTHER up to trim from time to time at least thirty-six inches which in the judgment of THIS ADPREMENT i the parties hereito. IN WITNESS WHERE WITNESSES: E. F. Be C.A. Per STATE OF MICHIGAN COUNTY OF ALLEGAN STATE DE WORT to me 1 Trendor and acknowledged purposes therein mention My commission expires THIS ADPREMENTS	Shisting of poles, wires pross, over and/or under legan, Township of Filmo stion & duit to be located more p a & house. Telephone Co. Inderstood that the iching and and all trees along s and the right to permit ther sommery. The grantee, will inter the grantee, will inter is hereby declared to be BOF, We have bereunts set abber terson B. On this 24th day No ary Fublic in that they exceuted the si- ned. Inter a set	, capes, conducts, the projectly which re, State of Michi articularly as fol to pay for all de an Beil felephone said line so as to the attachments of a lines will be er fere with its serv oinding upon the h our hand and seal	guys, and norse and oth- we own or in which we gan, and more fully der lows: The poles appri- mages done to crops or Company is hereby given keep the wires and cal f and/or carry in condi- ected or permitted on s ice or enfanger its lin- eirs successors suid as this 24th day : febru- Alle De Weerd Marie De Weerd Marie De Weerd Marie De Weerd Marie De Weerd Marie De Weerd C.p. Barber C.p. Barber	r fixtures have an in- carlied as wrimately property in the right bles cleared if the aid property es and that signs of ary, 1950.	
and appurtenances upon, an terest in the County of Al . 20 A/ M ² SW ² Sec maid line of poles or cont Morth & South East of barn by said company. I'' IS JURTHER up to trim from time to time at least thirty-six inches wires and cables of any of The grantor hare which in the judgment of THIS ADREMENT i the parties hereto. IN WITNESS WHERE WITNESSES: E. F. BE C.A. Bet STATE OF MICHIGAN COUNTY OF ALLEGAN STATE DE Woerd to me 1 reinfor and acknowledged purposes therein mention Ry commission expires Inm 7, 1932.	Substitute of poles, wires pross, over and/or under legan, Township of Filmo stion 8 duit to be located more p a & house. Telephone Co. Inderstood that the Lichig and and all trees along and that if the second s and the right to permit ther company. The grantes, will inter is hereby declared to be BOF. We have bereunts set abber terson 5. On this 24th day No ary Fublic i that they exceuted the second and the second and the second that they exceuted the second and the	, capes, conduits, the projectly which re, State of Michi articularly as fol to pay for all ds an Beil felephone said line so as to the attachments of a lines will be er fera with its serv oind ing upon the h our hand and seal y of February, 19% n and for said Con amed in and who ex ame as their free otary R aal	guys, and norse and oth- we own or in which we gan, and more fully der lows: The poles appri- mages done to crops or Company is hereby given keep the wires and cal f and/or carry in condi- ected or permitted on s ice or enfanger its lin- eirs successors suid as this 24th day : febru- Alle De Weerd Marie De Weerd Marie De Weerd Marie De Weerd Marie De Weerd Marie De Weerd C.p. Barber C.p. Barber	r fixtures have an in- corined as eximately property to the right bles cleared if the sid property es and that signs of ary, 1950. riber, a d Alle ument so tents and outmy,	
and appurtenances upon, an terest in the County of Al maid line of noles or com Horth & South East of barry by said company. I'' IS FURTHER up to trim from time to time at least thirty-six inches which in the judgment of The grantor here which in the judgment of THIS ADPREMENT i the parties hereto. IN WITHESSES: E. F. Be G.A. Per STATE OF MICHIGAN COUNTS OF ALLEGAN STATE OF MICHIGAN CONTRO FALLEGAN STATE AND REAL SOUTHER AND ALLEGAN STATE AND	Substitute of poles, wires pross, over and/or under legan, Township of Filmo stion 8 duit to be located more p a & house. Telephone Co. Inderstood that the Lichig and and all trees along and that if the second s and the right to permit ther company. The grantes, will inter is hereby declared to be BOF. We have bereunts set abber terson 5. On this 24th day No ary Fublic i that they exceuted the second and the second and the second that they exceuted the second and the	, capes, conduits, the projectly which articularly as fol to pay for all de an Beil felephone said line so as to the attachments of the attachments of the attachments of a lines will be er fere with its serv oinding upon the h our hand and seal our hand and seal y of February, 193 and for said Cou ame as their free otary A Received for Recon- nate for Recon-	guys, and nors and oth, we own or in which we gan, and more fully der laws: The poles appri- mages done to grops or Upmpany is hereby gives keep the wires and cal f and/ov carry in condu- acted or permitted on s ice or enfanger its lin- eirs successors and as this 24th day : f febru Alls De Weerd Marie De Weerd Marie De Weerd Marie De Weerd Co, before me, the subso nty, personally appears counted the within inst mat and deed for the in <u>E.F. Barber</u> Otary Fublic for Lent C.	r fixtures have an in- corlined as wimately property the right les cleared if the signs of ary, 1950. riber, a d.Alle ument *s tents and outny, 	
and appurtenances upon, an terest in the County of Al maid line of noles or com Horth & South East of barry by said company. I'' IS FURTHER up to trim from time to time at least thirty-six inches which in the judgment of The grantor here which in the judgment of THIS ADPREMENT i the parties hereto. IN WITHESSES: E. F. Be G.A. Per STATE OF MICHIGAN COUNTS OF ALLEGAN STATE OF MICHIGAN CONTRO FALLEGAN STATE AND REAL SOUTHER AND ALLEGAN STATE AND	Survey and/or under liegan, Township of Filmo stion 8 duit to be located more p a k house. Telephone Go. Inderstood that the Lichig and the right to permit there ompany. Suby covenants that no wire the grantes, will inter the grantes that no wire the grantes that no wire the grantes will inter the grantes that no wire the grantes that no wire the grantes will inter the grantes that the be- solved. The grantes the second the second that they executed the second and the grantes the second the second the second the second the second the sec	, capes, conduits, the projectly which articularly as fol to pay for all de an Beil felephone said line so as to the attachments of the attachments of the attachments of a lines will be er fere with its serv oinding upon the h our hand and seal our hand and seal y of February, 193 and for said Cou ame as their free otary A Received for Recon- nate for Recon-	guys, and norse and oth- we own or in which we gan, and more fully des- lows: The poles ampri- mages done to grops or Company is hereby given keep the wires and cal f and/ov carry in condu- ected or permitted on s ice or enfanger its lin- eirs successors sud as this 24th day : febru- Alle De Weerd Marle De Weerd C, before me, the subso- nty, personally appeare ecuted the within instr- act and deed for the in <u>E.P. Barber</u> Otary Public for Lent County 	r fixtures have an in- corlined as wimately property the right les cleared if the signs of ary, 1950. riber, a d.Alle ument *s tents and outny, 	
and appurtenances upon, an terest in the County of Al maid line of noles or com Horth & South East of barry by said company. I'' IS FURTHER up to trim from time to time at least thirty-six inches which in the judgment of The grantor here which in the judgment of THIS ADPREMENT i the parties hereto. IN WITHESSES: E. F. Be G.A. Per STATE OF MICHIGAN COUNTS OF ALLEGAN STATE OF MICHIGAN CONTRO FALLEGAN STATE AND REAL SOUTHER AND ALLEGAN STATE AND	Survey and/or under liegan, Township of Filmo stion 8 duit to be located more p a k house. Telephone Go. Inderstood that the Lichig and the right to permit there ompany. Suby covenants that no wire the grantes, will inter the grantes that no wire the grantes that no wire the grantes will inter the grantes that no wire the grantes that no wire the grantes will inter the grantes that the be- solved. The grantes the second the second that they executed the second and the grantes the second the second the second the second the second the sec	, capes, conduits, the projectly which articularly as fol to pay for all de an Beil felephone said line so as to the attachments of the attachments of the attachments of a lines will be er fere with its serv oinding upon the h our hand and seal our hand and seal y of February, 193 and for said Cou ame as their free otary A Received for Recon- nate for Recon-	guys, and norse and oth- we own or in which we gan, and more fully des- lows: The poles ampri- mages done to grops or Company is hereby given keep the wires and cal f and/ov carry in condu- ected or permitted on s ice or enfanger its lin- eirs successors sud as this 24th day : febru- Alle De Weerd Marle De Weerd C, before me, the subso- nty, personally appeare ecuted the within instr- act and deed for the in <u>E.P. Barber</u> Otary Public for Lent County 	r fixtures have an in- corlined as wimately property the right les cleared if the signs of ary, 1950. riber, a d.Alle ument *s tents and outny, 	
and appurtenances upon, an terest in the County of Al maid line of noles or com Horth & South East of barry by said company. I'' IS FURTHER up to trim from time to time at least thirty-six inches which in the judgment of The grantor here which in the judgment of THIS ADPREMENT i the parties hereto. IN WITHESSES: E. F. Be G.A. Per STATE OF MICHIGAN COUNTS OF ALLEGAN STATE OF MICHIGAN CONTRO FALLEGAN STATE AND REAL SOUTHER AND ALLEGAN STATE AND	Survey and/or under liegan, Township of Filmo stion 8 duit to be located more p a k house. Telephone Go. Inderstood that the Lichig and the right to permit there ompany. Suby covenants that no wire the grantes, will inter the grantes that no wire the grantes that no wire the grantes will inter the grantes that no wire the grantes that no wire the grantes will inter the grantes that the be- solved. The grantes the second the second that they executed the second and the grantes the second the second the second the second the second the sec	, capes, conduits, the projectly which articularly as fol to pay for all de an Beil felephone said line so as to the attachments of the attachments of the attachments of a lines will be er fere with its serv oinding upon the h our hand and seal our hand and seal y of February, 193 and for said Cou ame as their free otary A Received for Recon- nate for Recon-	guys, and norse and oth- we own or in which we gan, and more fully des- lows: The poles ampri- mages done to grops or Company is hereby given keep the wires and cal f and/ov carry in condu- ected or permitted on s ice or enfanger its lin- eirs successors sud as this 24th day : febru- Alle De Weerd Marle De Weerd C, before me, the subso- nty, personally appeare ecuted the within instr- act and deed for the in <u>E.P. Barber</u> Otary Public for Lent County 	r fixtures have an in- corlined as wimately property the right les cleared if the signs of ary, 1950. riber, a d.Alle ument *s tents and outny, 	
and appurtenances upon, at terest in the County of Al N. 20 4/ M ² SW ² Sec said line of noles or com North & South East of barr by said company. It' IS FURTHER wi to trim from time to time at least thirty-six inches which in the judgment of The grantor here which in the judgment of THIS ADPREMENT i the parties hereto. IN WITHESSES: <u>E. F. Se</u> <u>C.A. Per</u> STATE OF MICHICAN COUNTY OF ALLEGAN STATE OF MICHICAN SOUNTY OF ALLEGAN State of MICHICAN COUNTY OF ALLEGAN State of a spires and acknowledged purphenes therein centlor the commission expires and 7, 1938	Survey and/or under liegan, Township of Filmo stion 8 duit to be located more p a k house. Telephone Go. Inderstood that the Lichig and the right to permit there ompany. Suby covenants that no wire the grantes, will inter the grantes that no wire the grantes that no wire the grantes will inter the grantes that no wire the grantes that no wire the grantes will inter the grantes that the be- solved. The grantes the second the second that they executed the second and the grantes the second the second the second the second the second the sec	, capes, conduits, the projectly which articularly as fol to pay for all de an Beil felephone said line so as to the attachments of the attachments of the attachments of a lines will be er fere with its serv oinding upon the h our hand and seal our hand and seal y of February, 193 and for said Cou ame as their free otary A Received for Recon- nate for Recon-	guys, and norse and oth- we own or in which we gan, and more fully des- lows: The poles ampri- mages done to grops or Company is hereby given keep the wires and cal f and/ov carry in condu- ected or permitted on s ice or enfanger its lin- eirs successors sud as this 24th day : febru- Alle De Weerd Marle De Weerd C, before me, the subso- nty, personally appeare ecuted the within instr- act and deed for the in <u>E.P. Barber</u> Otary Public for Lent County 	r fixtures have an in- corlined as wimately property the right les cleared if the signs of ary, 1950. riber, a d.Alle ument *s tents and outny, 	

APPENDIX B

• USER PROVIDED QUESTIONNAIRE •



517-788-3000 www.cai-engr.com P.O. Box 1124 Jackson, MI 49204-1124

May 2, 2013

Driesenga & Associates, Inc. Attention: Michael Stork Environmental Scientist 4111 Jackson Ave. Ann Arbor, MI 48103

RE: Notice to Proceed – Phase I Environmental Assessment West Michigan Regional Airport – Holland, MI Parcel: Johnson Controls Interiors-150 Regent Boulevard, Holland, MI

Dear Mr. Stork:

As mentioned, please proceed with the Phase I ESA on the referenced property in accordance with your scope of services dated January 14, 2013 and the Purchase Order# 213020. I was informed that you could contact David Hightower of Johnson Controls Interiors (JCI) (cell # 616-836-5656/office 616-394-2757) e-mail: <u>dave.hightower@jci.com</u> to set up an appointment to view the property or if you have any questions for the owner. If needed, a Commonwealth employee can assist in arranging your access to the property.

I have also enclosed a copy of the title commitment and the questionnaire.

If you have any questions, or seek further information, please contact me at (517) 817-1604 or <u>dhkirkland@cai-engr.com</u>.

Sincerely,

Agent for City of Holland

esmont Kuhland

Desmond Kirkland, SR/WA Land Services Agent

Attachments



USER PROVIDED QUESTIONNAIRE

Driesenga & Associates has been retained to perform an All Appropriate Inquiry Phase I Environmental Site Assessment for a site located at <u>150 Regent Blvd</u>, <u>Holland, Michigan</u>. In accordance with ASTM E1527, we ask that you answer the following questions in good faith and to the best extent of your knowledge:

A. What is your relationship to the site (e.g., owner, prospective buyer, prospective lender, etc.)?
 Commonwealth Associates has been contracted to provide acquisition services to

the city of Holland the Holland Airport Authority for the purchase of approximately 18+ acres for the eventual reconstruction of the West Michigan Regional Airport.

B. What is the current use of the property (e.g., residential, commercial, industrial, agricultural, etc.)?

Although the property is considered vacant, it is presently being used for farming. According to the Mike Collins, Chief Real Officer for Johnson Controls Interior, there is no lease with the farmer but a Letter of Agreement to allow the adjacent farmer to use part of the land.

- C. What is the future intended use of the property? The future use of the property is for the expansion of the West Michigan Regional Airport including the construction of a new road running through the middle of the property and connecting Geurink Avenue to Regent Boulevard and Pine Avenue.
- D. Please detail any knowledge of current and/or previous ownership history. Attach any title records or chain of title information. The ownership is identified in the title report. It was originally owned by private individuals until purchased by the Prince Corporation, which is n/k//a Johnson Controls Incorporated.
- E. Do you know of any past or present environmental liens on the property? The title report indicates there is none. According to representatives of JCI, they also know of none. It has remained vacant.
- F. Do you have any specialized and/or actual knowledge or experience that would indicate an environmental concern at the property? None at this time.
- G. Does the property have a significantly lower purchase price than a comparable property? If so, what is the reason for the lower price?

None at this time.

H. Are you aware of any commonly known or reasonably ascertainable information within the local community that would indicate a recognized environmental condition in connection with the property?

None at this time.



I. Do you know of any pending, threatened, or past litigation relevant to hazardous substances or petroleum products in, on, or from the property?

None at this time.

J. Do you know of any pending, threatened, or past administrative proceedings relevant to hazardous substances or petroleum products in, on, or from the property?

None at this time.

K. Do you know of any notices from any government entity regarding any possible violation of environmental laws or possible liability relating to hazardous substances or petroleum products?

Preliminary discussion with owner's representatives and review of the title report indicate there is none at this time.

L. Please state the reason that this Phase I ESA is being performed.

The Phase I Environmental Assessment is required as part of the due diligence requirements when funding from state and federal agencies are used in purchasing property in fee simple for Airport projects. The funding for this project is through the Federal Aviation Administration and Michigan Department of Transportations' Office of Aeronautics

M. Do you have title records? If so, please provide them to our office (it is the User's responsibility to have a title search conducted).

Yes, and they are attached.

This questionnaire was completed by:

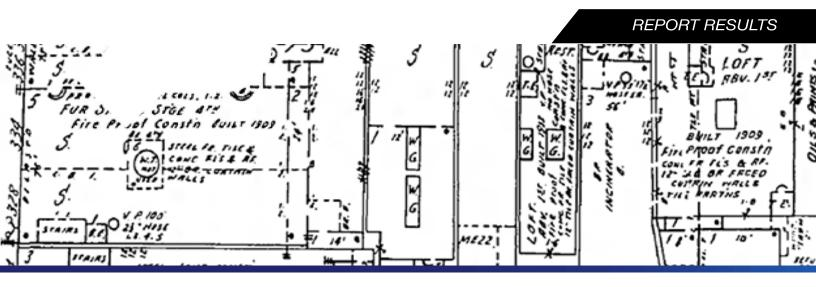
Name:	Desmond Kirkland
Signature:	Desmort Kuhlar
Title:	Land Services Agent
Firm:	Commonwealth Associates, Inc.
Address:	P. O. Box 1124
	Jackson, MI 49204-1124

APPENDIX C

• SANBORN FIRE INSURANCE MAPS •



Fire Insurance Map Results



Report Results for:

Michael Stork Driesenga & Associates, Inc 455 East 8th Street, Suite 100 Holland, MI 49423 2104638739 NCFIM April 30, 2013



Subject Site:

Client's Project #:

Address:150 Regent BlvdCity, State Zip:Holland, MI 49423

Prepared For:

Name: Company: Address: City, State Zip: Michael Stork Driesenga & Associates, Inc 455 East 8th Street, Suite 100 Holland, MI 49423

ERS Order #:

Date:

April 30, 2013

2104638739

NCFIM

Historical Fire Insurance Map Search Result:

A search of our in-house collection of historical fire insurance maps was conducted for the above referenced site address. The review of our holdings has determined that no historical fire insurance maps are available within our collection for the referenced site; therefore they are not "reasonably ascertainable" according to ASTM standards. Environmental Record Search (ERS) certifies that a thorough search of our holdings has been completed.

Thank you for selecting ERS. **Researched by:**

frie Charles lefter

Eric Charles Exton

APPENDIX D

• CITY DIRECTORY REVIEW •



City Directory Research



Report Results for:

Michael Stork Driesenga & Associates 455 East 8th Street, Suite 100 Holland, MI 49423 2104638739 CDAC May 2, 2013



Subject Site:

Clients Project #:

Address:150 Regent BoulevardCity, State Zip:Holland, MI 49423

Prepared For:

Name:Michael StorkCompany:Driesenga & AssociatesAddress:455 East 8th Street, Suite 100City, State Zip:Holland, MI 49423

Date:

ERS Order #:

May 2, 2013

2104638739

CDAC

Enclosed are the results of our: <u>City Directory Research</u>

Thank you for selecting Environmental Record Search!

Included are the findings of our research of the subject site and immediate adjacent sites.

Years researched which did cover your site or adjacent sites:

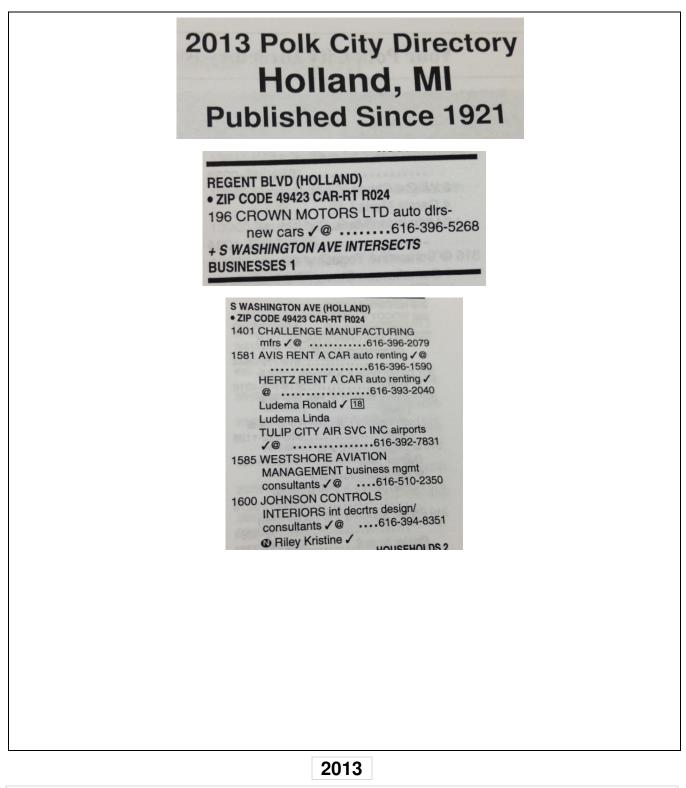
1990	1996	2001	2006	2013

Years researched which did NOT cover your site or adjacent sites:

1921	1960	1965	1970	1975
1980	1985			

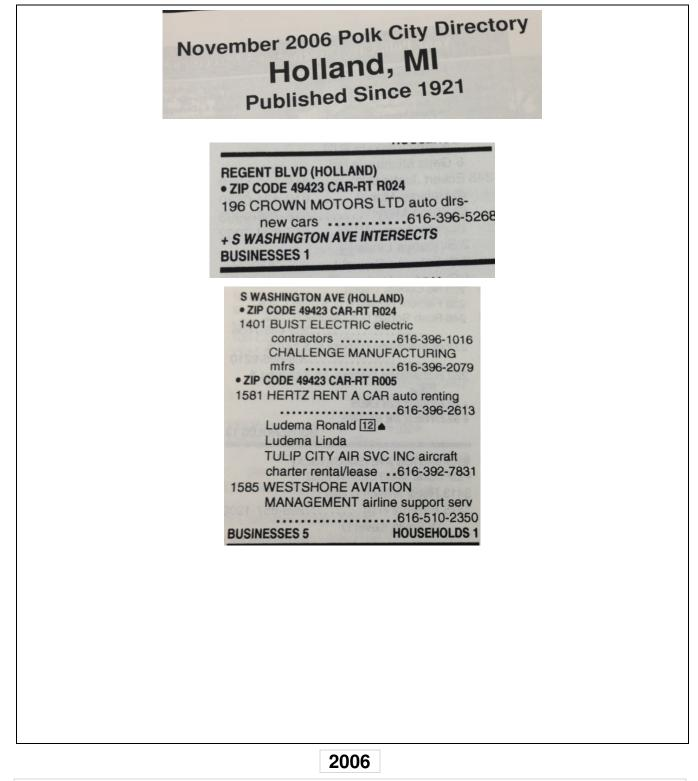
ERS's research has been limited to the information presented in the reviewed city directories only. All terms, conditions, and limitations normally associated with work contracted by **ERS** and presented or associated with the city directories are in effect at all times. This letter summary, all its information, and content have been derived from and rely upon the reviewed city directories. **ERS's** research has only been based on these books; **ERS** did not perform any type of independent investigation of any type, including as to the accuracy and/or completeness of the information derived or otherwise obtained from the secondary source or sources.





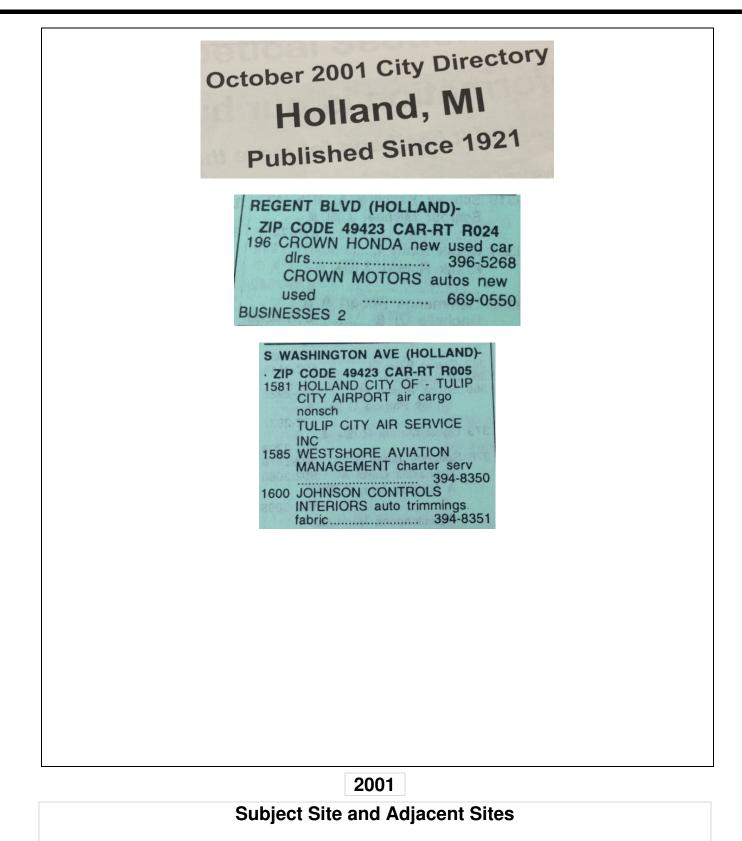
Subject Site and Adjacent Sites





Subject Site and Adjacent Sites



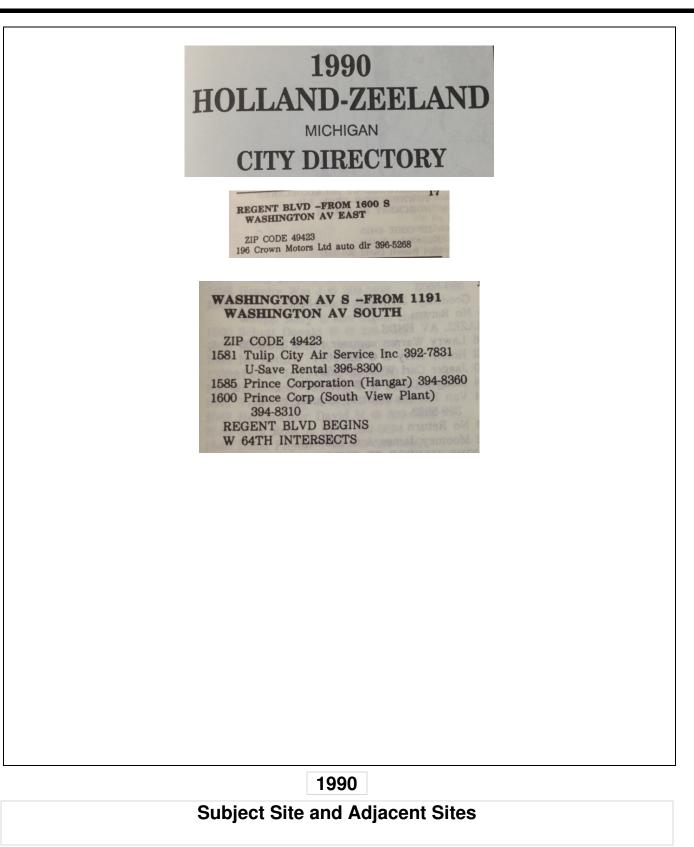






Subject Site and Adjacent Sites





APPENDIX E

• CITY OF HOLLAND & ALLEGAN COUNTY RECORDS •

General Property Information

 City of Holland

 [Back to Non-Printer Friendly Version]
 [Send To Printer]

Parcel: 03-02-08-300-030 Unit: CITY OF HOLLAND - ALLEGAN

NOTE: All 2013 values are subject to County and State Equalization.

NOTE: All 2013 Principal Residence Exemption values are subject to change until June 4th, 2013.

Property Address			[collapse]
120 REGENT BLVD HOLLAND, MI 49423			
Owner Information			[collapse]
JOHNSON CONTROLS INTERIORS HOOVER UNIVERSAL INC PO BOX 591 MILWAUKEE, WI 53201-0591		Unit:	03
Taxpayer Information			[collapse]
SEE OWNER INFORMATION			
General Information for Ta	ax Year 2013		[collapse]
Property Class: School District: State Equalized Value: APT # OF UNITS	2020 - COMM VACANT 03100 - HAMILTON \$162,500 0	Assessed Value: Taxable Value: Map # Date of Last Name Chg:	\$162,500 \$162,500 02/04/2013
Historical District:	N/A	Date Filed: Notes: Census Block Group:	N/A N/A
Principal Residence Exemption	June 1st	Final	
2014	0.0000 %	-	
2013	0.0000 %	0.0000 %	
Previous Year Info	MBOR Assessed	Final S.E.V.	Final Taxable
2012 2011	\$162,500 \$180,400	\$162,500 \$180,400	\$162,500 \$180,400
Land Information			[collapse]
Frontage		Depth	
Lot 1: 0.00 Ft.		0.00 Ft.	

Frontage:		
Total Acreage:	18.79	
Zoning Code:	NA	
Land Value:	\$325,000	Mortgage Code:
Land Improvements:	\$0	Lot Dimensions/Comments:
Renaissance Zone:	NO	
Renaissance Zone Expiration		
Date:		
ECF Neighborhood Code:	COM13	

Legal Information for 03-02-08-300-030

[collapse]

PT N 1/2 SW 1/4 DESC AS BEG AT PT ON W LN SEC 8 DISTANT S 01 DEG 13'09"E 100 FT FROM W 1/4 CORNER SEC 8 & PROCEEDING N 88 DEG 32'50"E 1206.41 FT PPL WITH AND 100 FT S OF E & W 1/4 LN SEC 8, TH S ABOUT 550 FT TO NLY LN OF AIRPORT PROPERTY, TH N 79 DEG 37'54"E TO A PT ON THE N/S 1/4 LN SEC 8 THAT IS S 01 DEG 57'36" E 411.97 FT FROM CTR PST SD SEC, TH W 2640 FT TO W LN SEC 8, TH S 01 DEG 13'09"E 100 FT TO POB EX N 40 FT OF E 1034.54 FT OF SW 1/4 SEC 8, ALSO EX ANY PT TAKEN, USED OR DEEDED FOR ROAD PURPOSES. SEC 8 T4N R15W APPROX 18.79 ACRES.

Sales Information

2 sale record(s) found.						
Sale Date	Sale Price	Instrument	Grantor	Grantee	Terms Of Sale	Liber/Page
02/11/1998	\$0.00	QC	PRINCE CORPORATION	PRINCE LLC OF MICH	FORECLOSURE	1714:920
11/20/1996	\$0.00	SD		PRINCE CORPORATION	ARMS LENGTH	1000:100

Building Information

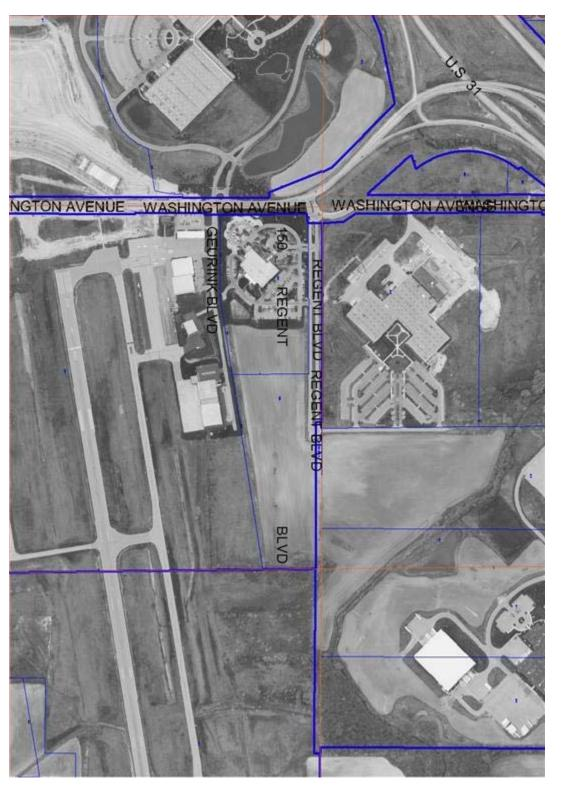
0 building(s) found.			
Description	Floor Area	Yr Built	Est. TCV

****Disclaimer:** BS&A Software provides this Web Site as a way for municipalities to display information online and is not responsible for the content or accuracy of the data herein. This data is provided for reference only and WITHOUT WARRANTY of any kind, expressed or inferred. Please contact your local municipality if you believe there are errors in the data. <u>Privacy Policy</u>

Image/Sketch for Parcel: 03-02-08-300-030

City of Holland

[Back to Non-Printer Friendly Version] [Send To Printer]



**Disclaimer: BS&A Software provides this Web Site as a way for municipalities to display information online and is not responsible for the content or accuracy of the data herein. This data is provided for reference only and WITHOUT WARRANTY of any kind, expressed or inferred. Please contact your local municipality if you believe there are errors in the data. <u>Privacy Policy</u>

Image/Sketch for Parcel: 03-02-08-300-030

City of Holland

[Back to Non-Printer Friendly Version] [Send To Printer]



****Disclaimer:** BS&A Software provides this Web Site as a way for municipalities to display information online and is not responsible for the content or accuracy of the data herein. This data is provided for reference only and WITHOUT WARRANTY of any kind, expressed or inferred. Please contact your local municipality if you believe there are errors in the data. <u>Privacy Policy</u>

Allegan County

[Back to Non-Printer Friendly Version] [Send To Printer]

Parcel: 53-02-08-300-030 Unit: 53 - CITY OF HOLLAND

For Further information, please contact the local unit listed above

Property Address			[collapse
120 REGENT BLVD HOLLAND, MI 49423			
Owner Information			[collapse
JOHNSON CONTROLS INTERIO HOOVER UNIVERSAL INC PO BOX 591 MILWAUKEE, WI 53201-0591	RS	Unit:	53
Taxpayer Information			[collapse
SEE OWNER INFORMATION			
General Information for	Tax Year 2013		[collapse
Property Class: School District: State Equalized Value:	2020 - COMM VACANT 03100 - HAMILTON \$162,500	Assessed Value: Taxable Value: Map #	\$162,500 \$162,500
APT # OF UNITS	0	Date of Last Name Chg: Date Filed: Notes:	02/04/2013 N/A
Historical District:	N/A	Census Block Group:	N/A
Principal Residence Exempt	ion June 1st	Final	
2013	0.0000 %	-	
2012	0.0000 %	0.0000 %	
Previous Year Info	MBOR Assessed	Final S.E.V.	Final Taxable
2012 2011	\$162,500 \$180,400	\$162,500 \$180,400	\$162,500 \$180,400
Land Information			[collapse
Frontage		Depth	
Lot 1: 0.00 Ft.		0.00 Ft.	
Lot 2: 0.00 Ft.		0.00 Ft.	
Lot 3: 0.00 Ft.		0.00 Ft.	
Total 0.00 Ft. Frontage:	Average D	Depth: 0.00 Ft.	
Total Acreage: Zoning Code:	18.79 NA		
Land Value: Land Improvements:	\$325,067 \$0	Mortgage Code: Lot Dimensions/Comments:	

https://is.bsasoftware.com/bsa.is/AssessingServices/ServiceAssessingDetails.aspx?dp=53-... 4/26/2013

Renaissance Zone: Renaissance Zone Expiration Date: ECF Neighborhood Code:	NO COM13	
Legal Information for 53-02		[collapse

PT N 1/2 SW 1/4 DESC AS BEG AT PT ON W LN SEC 8 DISTANT S 01 DEG 13'09"E 100 FT FROM W 1/4 CORNER SEC 8 & PROCEEDING N 88 DEG 32'50"E 1206.41 FT PPL WITH AND 100 FT S OF E & W 1/4 LN SEC 8, TH S ABOUT 550 FT TO NLY LN OF AIRPORT PROPERTY, TH N 79 DEG 37'54"E TO A PT ON THE N/S 1/4 LN SEC 8 THAT IS S 01 DEG 57'36" E 411.97 FT FROM CTR PST SD SEC, TH W 2640 FT TO W LN SEC 8, TH S 01 DEG 13'09"E 100 FT TO POB EX N 40 FT OF E 1034.54 FT OF SW 1/4 SEC 8, ALSO EX ANY PT TAKEN, USED OR DEEDED FOR ROAD PURPOSES. SEC 8 T4N R15W APPROX 18.79 ACRES.

Sales Information

2 sale record(s) found.									
Sale Date	Sale Price	Instrument	Grantor	Grantee	Terms Of Sale	Liber/Page			
02/11/1998	\$0.00	QC	PRINCE CORPORATION	PRINCE LLC OF MICH	FORECLOSURE	1714:920			
11/20/1996	\$0.00	SD		PRINCE CORPORATION	ARMS LENGTH	1000:100			

****Disclaimer:** BS&A Software provides this Web Site as a way for municipalities to display information online and is not responsible for the content or accuracy of the data herein. This data is provided for reference only and WITHOUT WARRANTY of any kind, expressed or inferred. Please contact your local municipality if you believe there are errors in the data. <u>Privacy Policy</u>

APPENDIX F

• AERIAL PHOTOGRAPHS •



Aerial Photograph Research

REPORT RESULTS



Report Results for:

Michael Stork Driesenga & Associates, Inc 455 East 8th Street, Suite 100 Holland, MI 49423 2104638739 AOTO May 2, 2013



Subject Site:

Client's Project #: N/A

Address:150 Regent BlvdCity, State Zip:Holland, MI 49423

Prepared For:

Name:Michael StorkCompany:Driesenga & Associates, IncAddress:455 East 8th Street, Suite 100City, State Zip:Holland, MI 49423

Date:

ERS Order #:

May 2, 2013

2104638739 AOTO

Enclosed are the results of our.....

Aerial Photograph Research.


Thank you for selecting *Environmental Record Search*!

Note: Instead of guessing what the boundaries of your site are or using arrows which may inadvertently block the view of important nearby features, we use one (or more) Locating Dots:

These Locating Dots are in the same exact location in each photograph to help you locate your site easily from year to year. Typically we try to use streets and intersections to reduce the chance of covering something important. If you have any problems locating your site, please call us and we are here to help.

All terms, conditions, and limitations normally associated with work contracted by **ERS** and presented or associated with aerial photography are in effect at all times. This letter summary, all its information, and content have been derived from and rely upon the reviewed aerial photographs. **ERS's** research has only been based on these images; **ERS** did not perform any type of independent investigation of any type, including as to the accuracy and/or completeness of the information derived or otherwise obtained from the secondary source or sources.





2005




Site: 150 Regent Blvd Holland, MI 49423

ENVIRONMENTAL RECORD SEARCH

©2013





1997



Site: 150 Regent Blvd Holland, MI 49423





1986



Site: 150 Regent Blvd Holland, MI 49423





1981



Site: 150 Regent Blvd Holland, MI 49423

6 of 14





1975



Site: 150 Regent Blvd Holland, MI 49423

7 of 14





1969



Site: 150 Regent Blvd Holland, MI 49423

ENVIRONMENTAL RECORD SEARCH





1956



Site: 150 Regent Blvd Holland, MI 49423

9 of 14





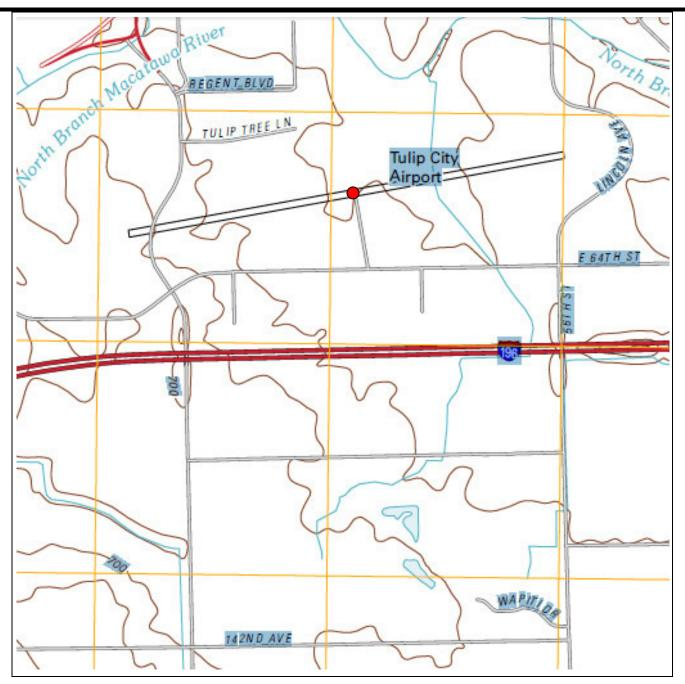
1947



Site: 150 Regent Blvd Holland, MI 49423

ENVIRONMENTAL RECORD SEARCH

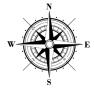




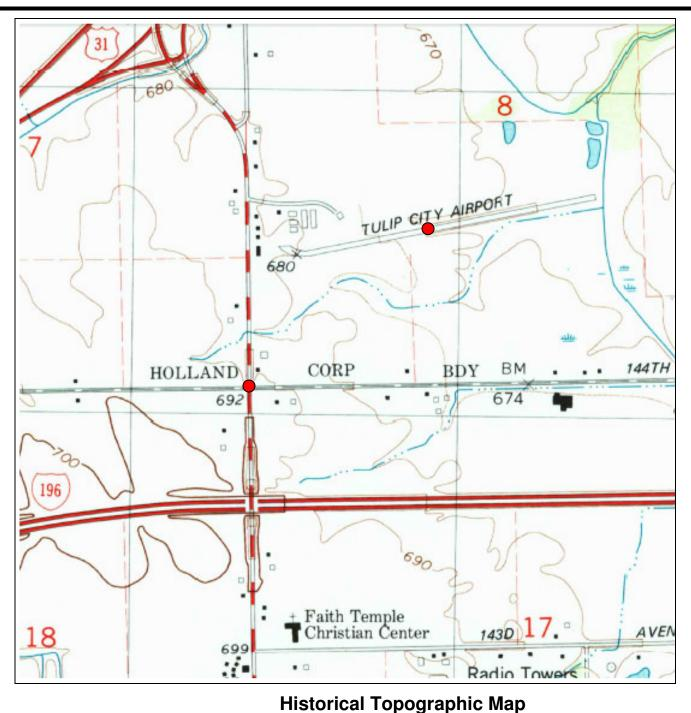
Historical Topographic Map

Site: 150 Regent Blvd Holland, MI 49423

Photorevised Date: Original Date: 2011 Quad: Hamilton West Series: 7.5 minute Original Scale: 1:24000 Contour Intervals: 10 feet





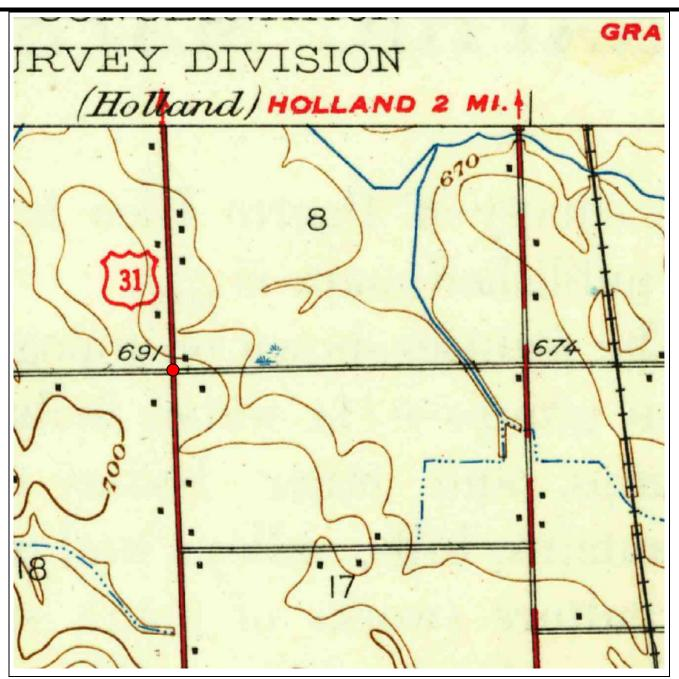


Site: 150 Regent Blvd Holland, MI 49423 Photorevised Date: 1981 Original Date: 1976 Quad: Hamilton West Series: 7.5 minute Original Scale: 1:24000 Contour Intervals: 10 feet



12 of 14



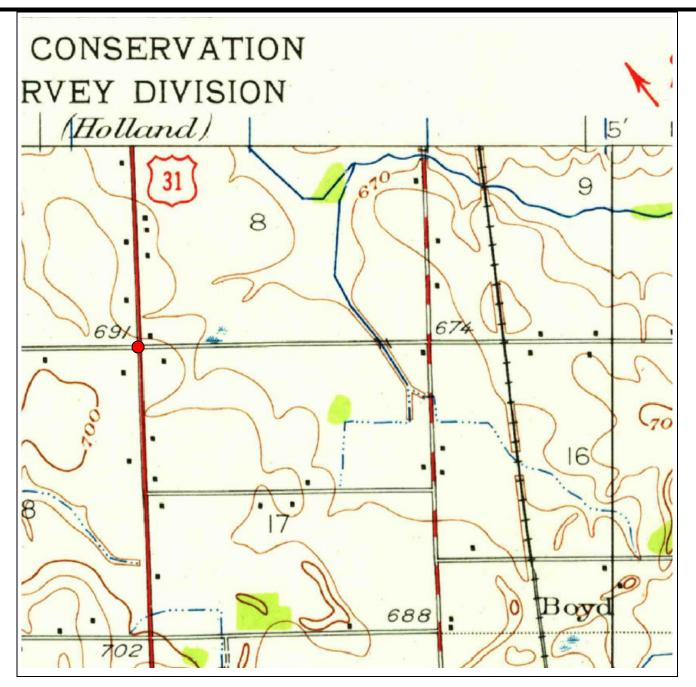


Historical Topographic Map

Site: 150 Regent Blvd Holland, MI 49423 Photorevised Date: Original Date: 1931 Quad: Fennville Series: 15 minute Original Scale: 1:62500 Contour Intervals: 10 feet








Historical Topographic Map

Site: 150 Regent Blvd Holland, MI 49423 Photorevised Date: Original Date: Quad: Series: Original Scale: Contour Intervals: 10 feet



APPENDIX G

• ENVIRONMENTAL RECORDS SEARCH REPORT •



Prepared by: ERS – Environmental Record Search (800) 377-2430

Site Location: 150 Regent Blvd Holland, MI 49423 (N 42-44-46, W 86-6-35) NAD83



<u>The Standard for ASTM/AAI Radius Searches</u> (One Mile Environmental Records Search, Exceeds ASTM 1527/1528 and EPA All Appropriate Inquiry)

CONTENTS

EXECUTIVE SUMMARY	1
LISTED OCCURRENCE SUMMARY	4
SITE LOCATION TOPOGRAPHIC MAP	7
SITE LOCATION STREET MAP	
1-MILE RADIUS STREET MAP W/OCCURENCES	9
1/4-MILE RADIUS STREET MAP W/OCCURRENCES	10
1-MILE TOPOGRAPHIC MAP W/OCCURRENCES	
LISTED OCCURRENCE DETAILS	
RECORD SOURCES SEARCHED	
OCCURRENCES NOT MAPPED	47
DISCLAIMER, LIMITS AND LIABILITIES	

EXECUTIVE SUMMARY

1	
C'4 A 11	150 Regent Blvd
Site Address:	Holland, MI 49423
Client Project Number:	
Coordinates:	N 42-44-46, W 86-6-35 (NAD 83)
Coordinates.	42.746227, -86.10963
	2104638739
ERS Project Number:	
	Not Listed
Subject Site Listed on the following lists:	Not Listed
•	
Subject Site Listed as Map ID#:	N/A
Subject Site Listen as Map 1D#.	
	Hamilton West
USGS 7.5 Minute Quad Map:	
	Township: 04N Range: 15W Section: 08
Township, Section and Range:	Township. 0414 Range. 15 W Section. 00
Site Elevation:	675
(feet above mean sea level)	
(leet above mean sea level)	
	Panel: Not available
Flood Zone:	
(FEMA Q3 Digital Data)	
	Untrouve Area Not Digitally Indexed
Fire Insurance Map Coverage:	Unknown: Area Not Digitally Indexed
Date of Report	April 26, 2013

INFORMATION ON THE REQUESTED LOCATION

LISTED OCCURRENCE EXECUTIVE SUMMARY

MAP ID	ID/NAME	ADDRESS	LIST	STATUS	DIST	ELEV
#						DIFF
1	BE9C5365-	1400 S PINE AVE	Hist-US	No	0.14	-3 ft
	MID000718619			Longer	miles	
	HERMAN			Listed	NW	
	MILLER INC					
2	MID000718619	1400 S PINE AVE	RCRA-US	Listed	0.14	-3 ft
	HERMAN				miles	
	MILLER INC				NW	
3	C-0265-02	1585 S Washington	Lust-Closed-MI	Closed	0.15	-3 ft
	Prince Hangar	1583 S Washington			miles	
		(formerly)			SW	
3	C-0552-93	1585 S Washington	Lust-Closed-MI	Closed	0.15	-3 ft
	Prince Hanger	1583 S Washington			miles	
		(formerly)			SW	
3	C-1128-93	1585 S Washington	Lust-Closed-MI	Closed	0.15	-3 ft
	Prince Hanger	1583 S Washington			miles	
		(formerly)			SW	
3	C-2323-91	1585 S Washington	Lust-Closed-MI	Closed	0.15	-3 ft
	Prince Hanger	1583 S Washington			miles	
		(formerly)			SW	

Copyright©2013, Environmental Record Search, All rights reserved.

www.RecCheck.com (800) 377-2430

MAP ID #	ID/NAME	ADDRESS	LIST	STATUS	DIST	ELEV DIFF
3	00004213	1585 S Washington	UST-MI	Active	0.15	-3 ft
	Wingspan LLC	1583 S Washington			miles	
		(formerly)			SW	
4	BE9C5365-	196 REGENT	Hist-US	No	0.25	7 ft
	MID982206476	BLVD		Longer	miles	
	CROWN			Listed	W	
	MOTORS LTD					
5	21005133300000		OGW-MI	Plugging	0.26	-9 ft
	SCHROTENBOE			Approved	miles	
	R, HENRY				NE	
6	C-1535-90	1581 S Washington	Lust-Closed-MI	Closed	0.32	13 ft
	Tulip City Air	Ave			miles	
	Service				SW	
7	C-0373-97	1600 S Washington	Lust-Closed-MI	Closed	0.36	17 ft
	Prince	Ave			miles	
	Corporation,				SW	
	Southview Ca					

Soil Type: (USGS STATSGO Data)

CAPAC 1% to 4% slopes, 35% of total RIDDLES 6% to 12% slopes, 9% of total SELFRIDGE 0% to 3% slopes, 18% of total PEWAMO 0% to 1% slopes, 3% of total PIPESTONE 0% to 3% slopes, 4% of total GRANBY 0% to 1% slopes, 2% of total COHOCTAH 0% to 1% slopes, 2% of total RIDDLES 1% to 6% slopes, 10% of total RIDDLES 12% to 18% slopes, 5% of total METEA 1% to 6% slopes, 3% of total RIMER 0% to 4% slopes, 5% of total ADRIAN 0% to 1% slopes, 1% of total COLWOOD 0% to 1% slopes, 2% of total HOUGHTON 0% to 1% slopes, 1% of total

In-House Aerial Photos or Historical Topo Maps

1994 Aerial File:FSXL3124 Rank: 4

KEY TO AERIAL RANK OR HISTORICAL TOPO MAPS

Rank:	Description:
4	The subject site located near center of Aerial or Topographical map.
3	The subject site located towards edge of Aerial or Topographical map.
2	The subject site is likely covered and located near outer edge of Aerial or Topographical map.
1	The subject site is likely covered and located near outer corner of Aerial or Topographical map.

Radon
For County: less than 2 pCi/L for the county. of homes predicted to be over 4 Pico Curies/Liter
For zip code 49423
Number of tests per zip code: 190
Number of tests where radon is $> 4 \text{ pCi/L}$: 12
Percentage of test where radon is > 4 pCi/L: 6.32%

LIST SEARCHED	DISTANCE SEARCHED (IN MILES)	OCCURRENCES FOUND
BF-MI	0.64	0
CERCLIS-US	0.64	0
Delisted-NPL-US	1.14	0
LUST-Open-MI	0.64	0
NPL-US	1.14	0
ROD-US	0.64	0
SS2-Open-MI	0.64	0
SS-MI	0.64	0
Tribal-LUST-Open	0.64	0

HIGH RISK* OCCURRENCES FOUND IN REQUESTED SEARCH RADIUS

* For the purposes of this report, "high risk" occurrences are those that have known contamination and have not received a "case closed" or "no further action" status from the agency that maintains the records.

LISTED OCCURRENCE SUMMARY

LIST SEARCHED	DISTANCE SEARCHED	SUBJECT	0.265	0.39	0.64	1.14	TOTAL			
	FEDERAL ASTM/AAI DATABASES									
BF-US	0.64	0	0	0	0	-	0			
Cerclis-	0.64	0	0	0	0	-	0			
Archived-US										
CERCLIS-US	0.64	0	0	0	0	-	0			
Controls-US	0.64	0	0	0	0	-	0			
Delisted-NPL-	1.14	0	0	0	0	-	0			
US										
ERNS-US	0.265	0	0	-	-	-	0			
Hist-US-EC	0.64	0	0	0	0	-	0			
Hist-US-IC	0.64	0	0	0	0	-	0			
HMIS-US	0.265	0	0	-	-	-	0			
NPL-US	1.14	0	0	0	0	-	0			
RCRA-COR-	1.14	0	0	0	0	-	0			
US										
RCRA-TSD-US	0.64	0	0	0	0	-	0			
RCRA-US	0.265	0	1	-	-	-	1			
Tribal-LUST-	0.64	0	0	0	0	-	0			
Closed										
Tribal-LUST-	0.64	0	0	0	0	-	0			
Open										
Tribal-UST	0.265	0	0	-	-	-	0			

	STATE ASTM/AAI DATABASES								
AST-MI	0.265	0	0	-	-	-	0		
BEA-MI	0.64	0	0	0	0	-	0		
BF-MI	0.64	0	0	0	0	-	0		
Controls-MI	0.64	0	0	0	0	-	0		
LUST-Closed-	0.64	0	4	2	0	-	6		
MI									
LUST-Open-MI	0.64	0	0	0	0	-	0		
SS2-Closed-MI	0.64	0	0	0	0	-	0		

Copyright©2013, Environmental Record Search, All rights reserved.

www.RecCheck.com (800) 377-2430


SS2-Open-MI	0.64	0	0	0	0	-	0
SS-MI	0.64	0	0	0	0	-	0
SWF-MI	0.64	0	0	0	0	-	0
UST-MI	0.39	0	1	0	-	-	1

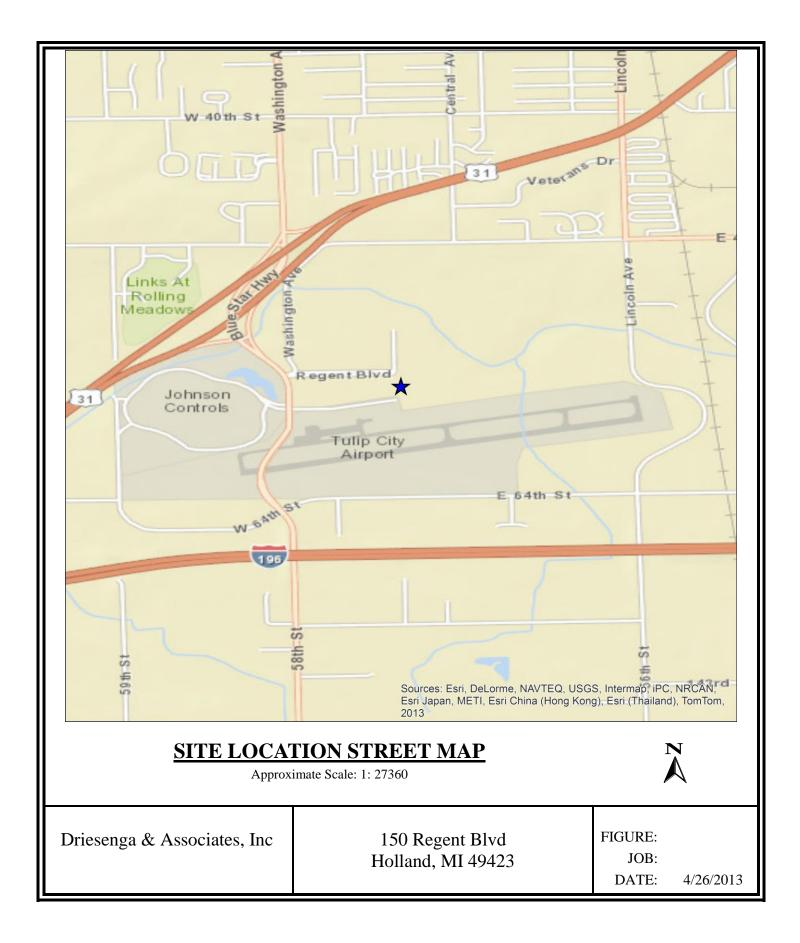
	SUPPLEMENTAL DATABASES									
AFS-US	0.265	0	0	-	-	-	0			
Air-MI	0.64	0	0	0	0	-	0			
BioFuel-US	0.39	0	0	0	-	-	0			
CDL-US	0.265	0	0	-	-	-	0			
EGRID-US	0.64	0	0	0	0	-	0			
FRS-US	0.265	0	0	-	-	-	0			
FUDS-US	1.14	0	0	0	0	-	0			
HIST-AST-MI	0.265	0	0	-	-	-	0			
Hist-FIFRA-US	0.265	0	0	-	-	-	0			
Hist-MI	0.39	0	0	0	-	-	0			
Hist-Trucking	0.39	0	0	0	-	-	0			
Hist-US	0.39	0	2	0	-	-	2			
ICIS-FEC-US	0.64	0	0	0	0	-	0			
ICIS-NPDES-	0.39	0	0	0	-	-	0			
US										
Med-Disposal-	0.265	0	0	-	-	-	0			
MI										
MINES-US	0.39	0	0	0	-	-	0			
NPDES-MI	0.39	0	0	0	-	-	0			
OGW-MI	0.39	0	1	0	-	-	1			
PADS-US	0.265	0	0	-	-	-	0			
PCB-US	0.265	0	0	-	-	-	0			
PCS-US	0.265	0	0	-	-	-	0			
PW-MI	0.64	0	0	0	0	-	0			
RADINFO-US	0.64	0	0	0	0	-	0			
RFG-Lab-US	0.265	0	0	-	-	-	0			
ROD-US	0.64	0	0	0	0	-	0			
Scrap-Tire-MI	0.265	0	0	-	-	-	0			
SSTS-US	0.39	0	0	0	-	-	0			
TRIS-US	0.265	0	0	-	-	-	0			
TSCA-US	0.265	0	0	-	-	-	0			
USGS-	1.14	0	0	0	0	-	0			
WaterWells										

	PROPRIETARY HISTORIC DATABASES									
Hist-Agriculture	0.265	0	0	-	-	-	0			
Hist-Auto	0.265	0	0	-	-	-	0			
Dealers										
Hist-Auto	0.265	0	0	-	-	-	0			
Repair										
Hist-Chemical	0.265	0	0	-	-	-	0			
Manufacturing										
Hist-Cleaners	0.265	0	0	-	-	-	0			
Hist-Machine	0.265	0	0	-	-	-	0			
Shop										
Hist-	0.265	0	0	-	-	-	0			
Manufacturing										

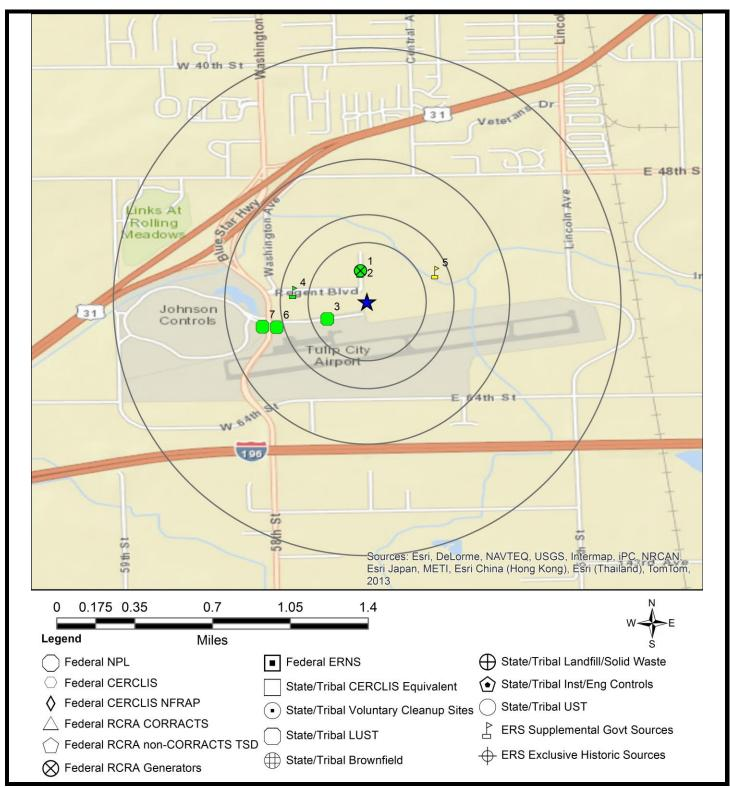
Copyright©2013, Environmental Record Search, All rights reserved.

Hist-Metal	0.265	0	0	-	-	-	0
Plating							
Hist-Mortuaries	0.265	0	0	-	-	-	0
Hist-Petroleum	0.265	0	0	-	-	-	0
Hist-Printers	0.265	0	0	-	-	-	0
Hist-RV-	0.265	0	0	-	-	-	0
Dealers							
Hist-Salvage	0.265	0	0	-	-	-	0
Hist-Service	0.265	0	0	-	-	-	0
Stations							
Hist-Vehicle-	0.265	0	0	-	-	-	0
Parts							



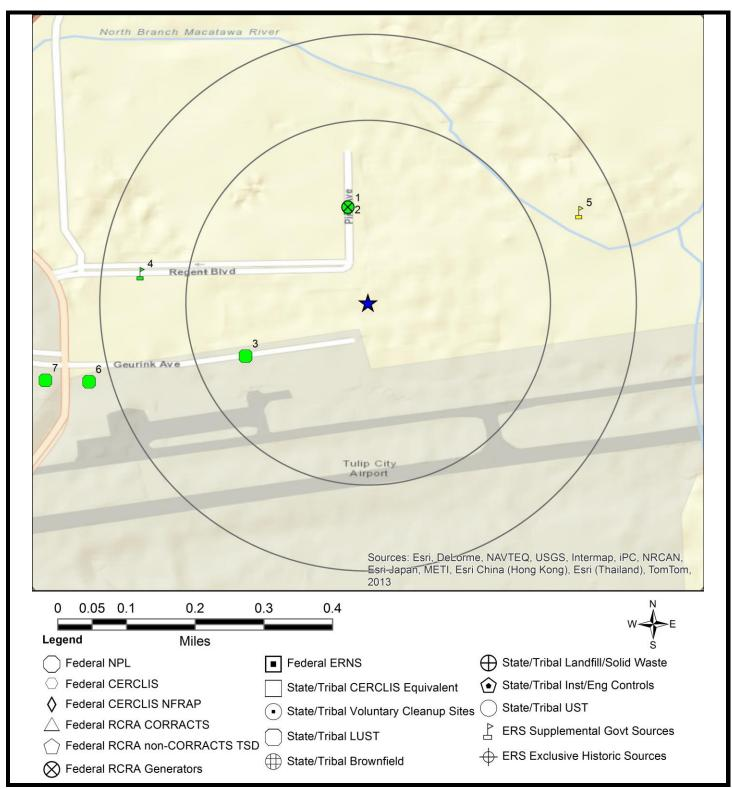


1-MILE RADIUS STREET MAP W/OCCURENCES



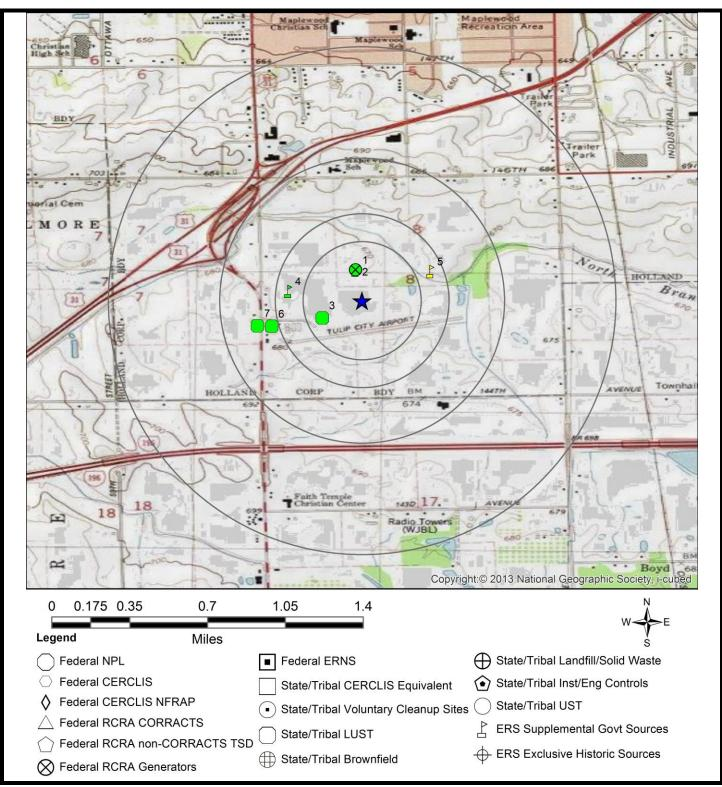
All plotted occurrences represent approximate locations based on geographic information provided by the respective agency. Actual locations may vary due to numerous reasons such as: the size of the property, accuracy of the provided location, accuracy of the software used to determine the location, etc. **Occurrences are shown in three colors** to give a visual indication of the potential risk of the listed occurrence based on the type of list and the current status of the occurrence. Occurrences shown in **RED** are locations with known contamination that have not received a "case closed" or "no further action" status. Occurrences shown in **YELLOW** have been listed by the respective agency, but do not always represent an environmental risk. The detailed status information and description of the list should be reviewed for further information. Occurrences shown in **GREEN** are occurrences that have active permits or have had contamination in the past but have received a "case closed" or "no further action" status and therefore do not likely present an environmental risk.

1/4-MILE RADIUS STREET MAP W/OCCURRENCES



All plotted occurrences represent approximate locations based on geographic information provided by the respective agency. Actual locations may vary due to numerous reasons such as: the size of the property, accuracy of the provided location, accuracy of the software used to determine the location, etc. **Occurrences are shown in three colors** to give a visual indication of the potential risk of the listed occurrence based on the type of list and the current status of the occurrence. Occurrences shown in **RED** are locations with known contamination that have not received a "case closed" or "no further action" status. Occurrences shown in **YELLOW** have been listed by the respective agency, but do not always represent an environmental risk. The detailed status information and description of the list should be reviewed for further information. Occurrences shown in **GREEN** are occurrences that have active permits or have had contamination in the past but have received a "case closed" or "no further action" status and therefore do not likely present an environmental risk.

1-MILE TOPOGRAPHIC MAP W/OCCURRENCES



All plotted occurrences represent approximate locations based on geographic information provided by the respective agency. Actual locations may vary due to numerous reasons such as: the size of the property, accuracy of the provided location, accuracy of the software used to determine the location, etc. **Occurrences are shown in three colors** to give a visual indication of the potential risk of the listed occurrence based on the type of list and the current status of the occurrence. Occurrences shown in **RED** are locations with known contamination that have not received a "case closed" or "no further action" status. Occurrences shown in **YELLOW** have been listed by the respective agency, but do not always represent an environmental risk. The detailed status information and description of the list should be reviewed for further information. Occurrences shown in **GREEN** are occurrences that have active permits or have had contamination in the past but have received a "case closed" or "no further action" status and therefore do not likely present an environmental risk.

LISTED OCCURRENCE DETAILS

LIST	STATUS	DISTANCE		ELEVATION	MAP ID		
Hist-US	No Longer Listed	0.14 miles NW	(672 ft (3 ft lower than site)	1		
	SITE NAME						
	BE9C5365- MID000718619						
	ADDRESS			CITY	ZIP		
	1400 S PINE AVE			HOLLAND	49423		
		DETAILS					
Previous List: RCRA Archived: 3/2/2011 Subject to corrective action	on: NO						

LIST	STATUS	DISTANCE		ELEVATION	MAP ID	
RCRA-US	Listed	0.14 miles NW	(672 ft (3 ft lower than site)	2	
	AGENCY ID#					
	HERMAN	MILLER INC			MID000718619	
	ADDRESS			CITY	ZIP	
	1400 S PINE AVE HOLLAND					
DETAILS						
http://oaspub.epa.gov/env ; NAICS1: OFFICE FURN Owner Name: NO ACTIV	Additional details may be found online using the following link: http://oaspub.epa.gov/enviro/fii_query_dtl.disp_program_facility?pgm_sys_id_in=MID000718619&pgm_sys_acrnm_in=RCRAINFO ; NAICS1: OFFICE FURNITURE (INCLUDING FIXTURES) MANUFACTURING Owner Name: NO ACTIVE O/OP AS NOT GENERATING WASTE Operator Name: NO ACTIVE O/OP AS NOT GENERATING WASTE					
Receive Date: 20020815 Current Site Name: HERMAN MILLER INC Receive Date: 20021231 Current Site Name: HERMAN MILLER INC Receive Date: 19800818 Current Site Name: HERMAN MILLER INC Receive Date: 20000503 Current Site Name: HERMAN MILLER INC						

Copyright©2013, Environmental Record Search, All rights reserved.

LIST	STATUS	DISTANCE		ELEVATION	MAP ID	
Lust-Closed-MI	Closed	0.15 miles SW	(672 ft (3 ft lower than site)	3	
	AGENCY ID#					
	C-0265-02					
	ADDRESS CITY					
	1585 S Washington	l		Holland	49423	
15	83 S Washington (forr	nerly)				
DETAILS						
URL: http://www.deq.sta Facility ID: 00004213 Release Date: May 8 200 Substance Released: Othe Release Status: Closed Release Closed Date: Ma Phone #: (616) 394-8350 County: Allegan District: Kalamazoo Distr Date_of_Collection: 20-1 Accuracy: 10 Accuracy_Value_Unit: M Horizontal_Datum: NAD Source: STATE OF MIC Point_Line_Area: POINT MTHD_OF_COLLECTIO	22 er y 6 2003 rict Office 2-2010 IETERS 83 HIGAN		e SA (Off		

LIST	STATUS	DISTANCE		ELEVATION	MAP ID
Lust-Closed-MI	Closed	0.15 miles SW	(672 ft (3 ft lower than site)	3
	AGENCY ID#				
	Prin	ce Hanger			C-0552-93
	ADDRESS			CITY	ZIP
1585 S Washington 1583 S Washington (formerly)				Holland	49423

DETAILS

URL: http://www.deq.state.mi.us/sid-web/LUST_Search.aspx Facility ID: 00004213 Release Date: May 14 1993 Substance Released: Unknown, Unknown Release Status: Closed Release Closed Date: Jul 15 1993 Phone #: (616) 394-8350 County: Allegan District: Kalamazoo District Office Date_of_Collection: 20-12-2010 Accuracy: 10 Accuracy_Value_Unit: METERS Horizontal_Datum: NAD83 Source: STATE OF MICHIGAN Point_Line_Area: POINT MTHD_OF_COLLECTION: GPS Code Meas. Standard Positioning Service SA Off

LIST	STATUS	DISTANCE	ELEVATION	MAP ID		
Lust-Closed-MI	Closed	0.15 miles SW	672 ft (3 ft lower than site)	3		
	SIT	E NAME		AGENCY ID#		
	C-1128-93					
	ADDRESS		СІТҮ	ZIP		
	1585 S Washingtor	1	Holland	49423		
158	1583 S Washington (formerly)					
DETAILS						
URL: http://www.deq.stat Facility ID: 00004213 Release Date: Sep 16 199 Substance Released: Usec Release Status: Closed Release Closed Date: Nov Phone #: (616) 394-8350 County: Allegan District: Kalamazoo Distr Date_of_Collection: 20-1 Accuracy: 10 Accuracy_Value_Unit: M Horizontal_Datum: NAD Source: STATE OF MICH Point_Line_Area: POINT MTHD_OF_COLLECTIO	3 1 Oil 7 23 1993 rict Office 2-2010 IETERS 83 HIGAN		e SA Off			

LIST	STATUS	DISTANCE		ELEVATION	MAP ID		
Lust-Closed-MI	Closed	0.15 miles SW	(672 ft 3 ft lower than site)	3		
	AGENCY ID#						
	C-2323-91						
	ADDRESS CITY						
	1585 S Washington	l		Holland	49423		
15	1583 S Washington (formerly)						
	DETAILS						
URL: http://www.deq.sta Facility ID: 00004213 Release Date: Oct 28 199 Substance Released: Unk Release Status: Closed Release Closed Date: Feb Phone #: (616) 394-8350 County: Allegan District: Kalamazoo Distr Date_of_Collection: 20-1 Accuracy: 10 Accuracy_Value_Unit: M Horizontal_Datum: NAD Source: STATE OF MIC: Point_Line_Area: POINT MTHD_OF_COLLECTIO	1 nown 24 1992 rict Office 2-2010 IETERS 83 HIGAN		e SA (Off			

LIST	STATUS	DISTANCE		ELEVATION	MAP ID
UST-MI	Active	0.15 miles SW	(672 ft (3 ft lower than site)	3
SITE NAME					AGENCY ID#
	Wing	gspan LLC			00004213
	ADDRESS			CITY	ZIP
1585 S Washington 1583 S Washington (formerly)				Holland	49423

DETAILS

URL: http://www.deq.state.mi.us/sid-web/Tank_Detail.aspx?mod=ust&Facility_ID=00004213 Owner Phone#: (616) 394-8350 Facility Phone: (616) 394-8350 County: Allegan District: Kalamazoo District Office Date of Collection: 20-12-2010 Accuracy: 10 Accuracy_Value_Unit: METERS Horizontal_Datum: NAD83 Source: STATE OF MICHIGAN Point_Line_Area: POINT MTHD_OF_COLLECTION: GPS Code Meas. Standard Positioning Service SA Off Tank ID: 1 Tank Status: Currently In Use Capacity (in Gallons): 12000 Installation Date: May 2 1978 Substance Stored: JET-A Tank Release Detection: Tank Tightness Testing, Inventory Control, Automatic Tank Gauging, Vapor Monitoring, Groundwater Monitoring Piping Release Detection: Automatic Line Leak Detectors, Interstitial Monitoring Double Walled Piping, Line Tightness Testing Piping Material : Fiberglass Reinforced Plastic, Cathodically Protected, Double Walled Piping Type: Pressure, Suction: No Valve At Tank Construction Material: Asphalt Coated or Bare Steel, Lined Interior Impressed Device: Yes Tank ID: F2 Tank Status: Currently In Use Capacity (in Gallons): 12000 Installation Date: May 2 1980 Substance Stored: JET-A Tank Release Detection: Automatic Tank Gauging Piping Release Detection: Line Tightness Testing Piping Material : WELDED BK PIPE, Fiberglass Reinforced Plastic, Cathodically Protected, Double Walled Piping Type: Pressure, Suction: No Valve At Tank, Pressure, Suction: No Valve At Tank, Pressure, Suction: No Valve At Tank Construction Material: Asphalt Coated or Bare Steel, Lined Interior Impressed Device: Yes Tank ID: U01 Tank Status: Removed from Ground Capacity (in Gallons): 2000 Installation Date: May 2 1984 Substance Stored: Used Oil Removed / Closed Date: Sep 8 1993 Piping Material : Fiberglass reinforced plastic Piping Type: Suction: No Valve At Tank Construction Material: Epoxy Coated Steel Impressed Device: No

LIST	STATUS	DISTANCE		ELEVATION	MAP ID		
Hist-US	No Longer Listed	0.25 miles W	(682 ft 7 ft higher than site)	4		
	AGENCY ID#						
	BE9C5365- MID982206476						
	ZIP						
	196 REGENT BLVI	D		HOLLAND	49423		
		DETAILS					
-	Previous List: RCRA						

LIST	STATUS	DISTANCE		ELEVATION	MAP ID
OGW-MI	Plugging Approved	0.26 miles NE	(666 ft (9 ft lower than site)	5
SITE NAME					AGENCY ID#
	SCHROTE	NBOER, HENRY			21005133300000
ADDRESS				СІТҮ	ZIP

DETAILS

Permit Number: 13330 Well Number: 1 Well Type: Dry Hole Lease_Nm: SCHROTENBOER, HENRY DeepestFmtn: TRVR4 DrillersTD: 1497 Cnty_APINo: 5 Slant: V Wl_Status: PLA definition: Plugging Approved Source_Loc: C Wh_Sec: 8 Wh_Twpn: 4 Wh_RngN: 15 Wh_RngD: W Wh_QQQ: SW Wh_QQ: SW Wh_Q: NE WH_GeoRef_X: 491265.7 WH_GeoRef_Y: 244138.57 BH_GeoRef_X: 491265.7 BH_GeoRef_Y: 244138.57 BH_SourceLoc: C

LIST	STATUS	DISTANCE		ELEVATION	MAP ID
Lust-Closed-MI	Closed	0.32 miles SW	(1	688 ft 13 ft higher than site)	6
SITE NAME					AGENCY ID#
Tulip City Air Service					C-1535-90
ADDRESS			СІТҮ	ZIP	
1581 S Washington Ave			Holland	49423	

DETAILS

URL: http://www.deq.state.mi.us/sid-web/LUST_Search.aspx Facility ID: 00006278 Release Date: Aug 18 1990 Release Status: Closed Release Closed Date: May 15 1992 Phone #: (616) 392-7831 County: Allegan District: Kalamazoo District Office Date_of_Collection: 20-12-2010 Accuracy: 10 Accuracy_ Value_Unit: METERS Horizontal_Datum: NAD83 Source: STATE OF MICHIGAN Point_Line_Area: POINT MTHD_OF_COLLECTION: GPS Code Meas. Standard Positioning Service SA Off

LIST	STATUS	DISTANCE		ELEVATION	MAP ID	
Lust-Closed-MI	Closed	0.36 miles SW	(1	692 ft 17 ft higher than site)	7	
	AGENCY ID#					
	C-0373-97					
ADDRESS			CITY	ZIP		
1600 S Washington Ave				Holland	49423	
DETAILS						
URL: http://www.deq.stat Facility ID: 00035439 Release Date: Jun 2 1997 Substance Released: Dies Release Status: Closed Release Closed Date: Sep Phone #: (616) 392-5151 County: Allegan District: Kalamazoo Distr Date_of_Collection: 10-0 Accuracy: 100 Accuracy_Value_Unit: FI Horizontal_Datum: NAD Source: STATE OF MICH Point_Line_Area: POINT Desc_Catergory: Plant Er MTHD_OF_COLLECTIO	7 eel 9 4 1997 rict Office 5-2004 EET 83 HIGAN rhtrance (Freight)					

RECORD SOURCES SEARCHED

AFS-US

Air Facility System for Clean Air Act stationary sources

ASTM/AAI Category: ERS Supplemental Govt Sources

Description: AFS contains emissions, compliance, and enforcement data on stationary sources of air pollution. Regulated sources cover a wide spectrum; from large industrial facilities to relatively small operations such as dry cleaners (automobiles and other mobile air pollution sources are tracked by a different AIRS subsystem (AMS).

Agency: Environmental Protection Agency Phone Number: 2025645962 Date last updated: 2/28/2013 Date last checked: 2/13/2013 **Distance searched:** 0.265 miles Sites: None Found

Air-MI

Michigan Air Permits

ASTM/AAI Category: ERS Supplemental Govt Sources

Description: The operating permits program is a national permitting system required by Title V of the Federal Clean Air Act of 1990 and is administered by each state. In Michigan, these permits are known as "Renewable Operating Permits." Each "major source" is subject to Title V. Major sources emit or have the potential to emit 10 tons per year of any one hazardous air pollutant (HAP), 25 tons per year of any combination of HAPs, or 100 tons per year of any other regulated air contaminant.

Agency: Michigan Department of Environmental Quality

Phone Number: 5173737033 Date last updated: 2/12/2013 Date last checked: 2/8/2013 **Distance searched:** 0.64 miles Sites: None Found

AST-MI

Aboveground Storage Tanks ASTM/AAI Category: State/Tribal UST **Description:** Complete listing of active and closed Aboveground Storage Tanks. Owner and tank information is included. Agency: Michigan Department of Environmental Quality **Phone Number: 8006629278** Date last updated: 2/19/2013 Date last checked: 2/19/2013 **Distance searched:** 0.265 miles

Sites: None Found

BEA-MI

Baseline Environmental Assessment ASTM/AAI Category: State/Tribal Brownfield

Description: A Baseline Environmental Assessment (BEA) allows people to purchase or begin operating at a facility without being held liable for existing contamination. BEA's are intended to foster the redevelopment and reuse of contaminated properties (known as Brownfield's) by preventing innocent new owners or operators from being held liable for preexisting contamination they did not cause at a facility.

Agency: Michigan Department of Environmental Quality

Phone Number: 8006629278

Date last updated: 2/12/2013

Date last checked: 2/7/2013

Distance searched: 0.64 miles

Sites:

None Found

BF-MI

Brownfield Sites

ASTM/AAI Category: State/Tribal Brownfield

Description: Brownfield locations in Michigan being tracked by the agency. These sites have been underutilized due to known or perceived contamination and associated liability.

Agency: Michigan Department of Environmental Quality Phone Number: 8006629278

Date last updated: 2/25/2013 Date last checked: 2/6/2013

Distance searched: 0.64 miles

Sites:

None Found

BF-US

A Listing of Brownfields Sites

ASTM/AAI Category: Federal Brownfield

Description: Brownfields sites listed under the "Cleanups in My Community" program maintained by EPA.

Agency: U.S. Environmental Protective Agency

Phone Number: 2025662777

Date last updated: 2/15/2013

Date last checked: 2/12/2013

Distance searched: 0.64 miles **Sites:**

None Found

BioFuel-US Bio Diesel Fuel ASTM/AAI Category: ERS Supplemental Govt Sources Description: This database contains the EPA Fuels Programs facilities. **Agency:** U.S Environmental Protection Agency **Phone Number:** 2023439303 **Date last updated:** 2/13/2013 **Date last checked:** 2/12/2013 **Distance searched:** 0.39 miles **Sites:** None Found

CDL-US

National Clandestine Drug Lab Register

ASTM/AAI Category: ERS Supplemental Govt Sources

Description: National Clandestine Drug Lab Register. Contains addresses of some locations where law enforcement agencies reported they found chemicals or other items that indicated the presence of either clandestine drug laboratories or dumpsites.

Agency: Unites States Drug Enforcement Administration

Phone Number: 2023071000 **Date last updated:** 4/16/2013

Date last checked: 3/21/2013 **Distance searched:** 0.265 miles

Sites:

None Found

Cerclis-Archived-US

CERCLIS sites that have been archived ASTM/AAI Category: Federal CERCLIS NFRAP

Description: The Archive designation means that assessment at a site has been completed and EPA has determined no steps will be taken to designate the site as a priority by listing it on the National Priorities List (NPL). No further remedial action is planned for these sites under the Superfund Program.

Agency: United States Environmental Protection Agency

Phone Number: 8004249346

Date last updated: 2/13/2013

Date last checked: 2/12/2013

Distance searched: 0.64 miles

Sites:

None Found

CERCLIS-US

Comprehensive Environmental Response, Compensation, and Liability Information System

ASTM/AAI Category: Federal CERCLIS

Description: CERCLIS is the Comprehensive Environmental Response, Compensation, and Liability Information System. CERCLIS contains information on hazardous waste sites, potential hazardous waste sites, and remedial activities across the nation, including sites that are on the National Priorities List (NPL) or being considered for the NPL. **Agency:** United States Environmental Protection Agency

Phone Number: 8004249346 Date last updated: 2/26/2013 Date last checked: 2/12/2013 Distance searched: 0.64 miles Sites:

None Found

Controls-MI

Sites with Institutional and Engineering Controls

ASTM/AAI Category: State/Tribal Inst/Eng Controls

Description: Sites with Institutional and Engineering Controls identified by the Michigan Department of Environmental Quality. **Agency:** Michigan Department of Environmental Quality **Phone Number:** 8006629278 **Date last updated:** 12/26/2012 **Date last checked:** 2/8/2013 **Distance searched:** 0.64 miles

Sites:

None Found

<u>Controls-US</u> Controls List ASTM/AAI Category: Federal Inst/Eng Controls Description: Voluntary Action Program Sites

Description: Voluntary Action Program Sites with Engineering Controls and/or Institutional Controls placed on them and were identified by the Environmental Protection Agency.

Agency: Environmental Protection Agency Phone Number: 8004249346 Date last updated: 2/27/2013 Date last checked: 2/19/2013 Distance searched: 0.64 miles Sites: None Found

<u>Delisted-NPL-US</u> Delisted NPL Sites ASTM/AAI Category: Federal Delisted NPL

Description: Delisted NPL sites are facilities that have been romoved from the NPL list. EPA may delete a final NPL site if it determines that no further response is required to protect human health or the environment. **Agency:** Environmental Protection Agency **Phone Number:** 8004249346 **Date last updated:** 2/25/2013 **Date last checked:** 2/20/2013 **Distance searched:** 1.14 miles **Sites:** None Found

EGRID-US

Emissions & Generation Resource Facilities ASTM/AAI Category: ERS Supplemental Govt Sources

Description: Emissions & Generation Resource Integrated Database (eGRID) is a comprehensive source of data on the environmental characteristics of almost all electric power generated in the United States.

Agency: Environmental Protection Agency

Phone Number: 2023439340

Date last updated: 2/13/2013

Date last checked: 2/12/2013

Distance searched: 0.64 miles

Sites:

None Found

ERNS-US

Emergency Response Notification System

ASTM/AAI Category: Federal ERNS

Description: The primary function of the National Response Center is to serve as the sole national point of contact for reporting all oil, chemical, radiological, biological, and etiological discharges into the environment anywhere in the United States and its territories.

Agency: National Response Center Phone Number: 8004248802 Date last updated: 3/3/2013 Date last checked: 2/12/2013 Distance searched: 0.265 miles Sites: None Found

<u>FRS-US</u> Facility Registry Index (FINDS) ASTM/AAI Category: ERS Supplemental Govt Sources

Description: The Facility Registry System (FRS) is a centrally managed database that identifies facilities, sites or places subject to environmental regulations or of environmental interest. **Agency:** Environmental Protection Agency **Phase Number** 2022720167

Phone Number: 2022720167 Date last updated: 4/3/2013 Date last checked: 2/13/2013 Distance searched: 0.265 miles Sites: None Found

FUDS-US

Formerly Used Defense Sites

ASTM/AAI Category: ERS Supplemental Govt Sources

Description: The Department of Defense (DoD) is responsible for environmental restoration of properties that were formerly owned by, leased to or otherwise possessed by the United States and under the jurisdiction of the Secretary of Defense. Such properties are known as Formerly Used Defense Sites (FUDS). The Army is the executive agent for the program and the U.S. Army Corps of Engineers manages and directs the program's administration. The scope and magnitude of the FUDS program are significant, with more than 9,900 properties identified for potential inclusion in the program. Information about the origin and extent of contamination, land transfer issues, past and present property ownership, and program policies must be evaluated before DoD considers a property eligible for Defense Environment Restoration Account (DERA) funding under the FUDS program. Environmental cleanup procedures at FUDS are similar to those at active DoD installations.

Agency: Department of Defense Phone Number: 2025284285 Date last updated: 2/26/2013 Date last checked: 2/22/2013 Distance searched: 1.14 miles Sites: None Found

Hist-Agriculture

Historic Sources US: Ranches/Farms, Livestock/Agriculture ASTM/AAI Category: ERS Exclusive Historic Sources

Description: ERS has compiled proprietary lists of MILLIONS of records dating back to the 1800's that have shown up in historic resources and based on their classification, may have used hazardous materials or petroleum products. This listing includes sites such as: Ranches, Farms, Livestock, and/or Agriculture. This classification covers establishments primarily engaged in the production or feeding of beef cattle, except feedlots. Establishments also included are engaged in the production of cows' milk and other dairy products and in raising dairy heifer replacements. Such farms may process and bottle milk on the farm and sell at wholesale or retail. This category also includes establishments primarily engaged in the production of animal specialties, not elsewhere

classified, such as pets, bees, worms, and laboratory animals. Furthermore, this industry includes establishments primarily engaged in the production of cash grains, not elsewhere classified. Primary cash grains in this classification include dry field and seed peas and beans, safflowers, sunflowers, and popcorn. **Agency:** Environmental Record Search (ERS) **Phone Number:** 8003772430 **Date last updated:** Historical Database **Date last checked:** N/A **Distance searched:** 0.265 miles **Sites:** None Found

HIST-AST-MI

Aboveground Storage Tanks ASTM/AAI Category: ERS Supplemental Govt Sources Description: Complete listing of active and closed Aboveground Storage Tanks. Owner and tank information is included. Agency: Michigan Department of Environmental Quality Phone Number: 8006629278 Date last updated: Historical Database Date last checked: N/A Distance searched: 0.265 miles Sites: None Found

Hist-Auto Dealers

Historic Sources US: Auto and Truck Dealers ASTM/AAI Category: ERS Exclusive Historic Sources

Description: ERS has compiled proprietary lists of MILLIONS of records dating back to the 1800's that have shown up in historic resources and based on their classification, may have used hazardous materials or petroleum products. This listing includes sites such as: Auto Dealers. This classification is comprised of establishments involved in the retail sale of new automobiles and light trucks. This category also covers establishments primarily engaged in the retail sale of used cars only, with no sales of new automobiles, new automobile tires, batteries, and other automobile parts and accessories.

Agency: Environmental Record Search (ERS)

Phone Number: 8003772430

Date last updated: Historical Database

Date last checked: N/A

Distance searched: 0.265 miles

Sites:

None Found

<u>Hist-Auto Repair</u> Historic Sources US: Automotive and Truck Tire Dealers

ASTM/AAI Category: ERS Exclusive Historic Sources

Description: ERS has compiled proprietary lists of MILLIONS of records dating back to the 1800's that have shown up in historic resources and based on their classification, may have used hazardous materials or petroleum products. This listing includes sites such as: Auto Repair and Tire Dealers. This classification is primarily selling, tires, replacement parts, batteries, and other automotive accessories. In addition, many operate service departments.

Agency: Environmental Record Search (ERS) Phone Number: 8003772430 Date last updated: Historical Database Date last checked: N/A Distance searched: 0.265 miles Sites: None Found

Hist-Chemical Manufacturing

Historic Sources US: Manufacturing and Distribution of Chemicals, Gases, and/or Solids

ASTM/AAI Category: ERS Exclusive Historic Sources

Description: ERS has compiled proprietary lists of MILLIONS of records dating back to the 1800's that have shown up in historic resources and based on their classification, may have used hazardous materials or petroleum products. This listing includes sites such as: Manufacturing and Distribution of Chemicals, Gases, and/or Solids. This industry classification includes establishments engaged in manufacturing alkalies and chlorine. Examples of products include compressed or liquefied chlorine, sodium or potassium hydroxide, sodium bicarbonate, and soda ash (not produced at mines). Manufacturing of industrial gases (organic as well as inorganic) that may be sold in compressed, liquid, or solid form. Industrial gases include acetylene, argon, carbon dioxide, helium, hydrogen, neon, nitrogen, nitrous oxide, and oxygen. Also, manufacturing industrial inorganic chemicals not elsewhere classified. A few examples are alum, ammonium compounds (except for fertilizer), industrial bleaches (sodium or calcium hypochlorite), chemical catalysts, hydrazine, hydrochloric acid, hydrogen peroxide, inorganic sodium compounds, and sulfuric acid. Other chemicals, not elsewhere classified, such as, fatty acids, essential oils, gelatin (except vegetable), sizes, bluing, laundry sours, writing and stamp pad ink, industrial compounds, such as boiler and heat insulating compounds, metal, oil, and water treating compounds, waterproofing compounds, and chemical supplies for foundries. This category also includes manufacturing various resins and plastics for sale to other industries that create plastic sheets, rods, films, and other products. The category also includes synthetic rubber, soap and detergents, rayon and acetate fibers. Furthermore, this category includes industrial and household adhesives, glues, caulking compounds, sealants, and linoleum, tile, rubber cements from vegetable, hardwood and softwood distillation products, natural dyes, tanning materials, and related products

Agency: Environmental Record Search (ERS) Phone Number: 8003772430 Date last updated: Historical Database Date last checked: N/A **Distance searched:** 0.265 miles **Sites:** None Found

Hist-Cleaners

Historic Sources US: Laundry, Cleaners, and Dry Cleaning Services ASTM/AAI Category: ERS Exclusive Historic Sources

Description: ERS has compiled proprietary lists of MILLIONS of records dating back to the 1800's that have shown up in historic resources and based on their classification, may have used hazardous materials or petroleum products. This listing includes sites, such as: Laundry, Cleaners, and Dry Cleaning Services. This category includes firms that primarily operate mechanical laundries powered with steam or other means, offer services, such as, dry cleaning or dyeing apparel, household fabrics, cleaning carpets and upholstered furniture, repair, alteration, and storage of clothes for individuals. Also, these establishments may provide laundered or dry-cleaned services to industrial, commercial, and government users. This category also includes establishments that primarily serve as agents for launderers and drycleaners. Furthermore, this category also includes businesses that primarily supply or rent to commercial establishments or household users the following laundered items: uniforms, gowns, and coats used by doctors, nurses, barbers, beauticians, and waitresses; table linens, bed linens, towels and toweling; and similar various items.

Agency: Environmental Record Search (ERS) Phone Number: 8003772430 Date last updated: Historical Database Date last checked: N/A Distance searched: 0.265 miles Sites: None Found

Hist-FIFRA-US

Case Administration Data from National Compliance Database (Federal Insecticide, Fungicide, and Rodenticide Act)

ASTM/AAI Category: ERS Supplementa

Description: This database is no longer maintained by EPA since 2006. The system tracked compliance monitoring and enforcement activities from the time an inspector conducts an inspection until the inspector closes the case or settles any resulting enforcement action(s). EPA now has the ICS database to track this information.

Agency: U.S. Environmental Protection Agency

Phone Number: 2025642501

Date last updated: Historical Database **Date last checked:** N/A **Distance searched:** 0.265 miles **Sites:**

None Found

Hist-Machine Shop

Historic Sources US: Machine Shops, Welding, Machine Repair ASTM/AAI Category: ERS Exclusive Historic Sources

Description: ERS has compiled proprietary lists of MILLIONS of records dating back to the 1800's that have shown up in historic resources and based on their classification, may have used hazardous materials or petroleum products. This listing includes sites, such as: Machine shops, welding shops and machine repair.

Agency: Environmental Record Search (ERS)

Phone Number: 8003772430 Date last updated: Historical Database Date last checked: N/A Distance searched: 0.265 miles Sites: None Found

Hist-Manufacturing

Historic Sources US:

ASTM/AAI Category: ERS Exclusive Historic Sources

Description: ERS has compiled proprietary lists of MILLIONS of records dating back to the 1800's that have shown up in historic resources and based on their classification, may have used hazardous materials or petroleum products. This listing includes manufacturing sites.

Agency: Environmental Record Search (ERS) Phone Number: 8003772430 Date last updated: Historical Database Date last checked: N/A Distance searched: 0.265 miles Sites: None Found

Hist-Metal Plating

Historic Sources US:

ASTM/AAI Category: ERS Exclusive Historic Sources

Description: ERS has compiled proprietary lists of MILLIONS of records dating back to the 1800's that have shown up in historic resources and based on their classification, may have used hazardous materials or petroleum products. This listing includes metal plating sites.

Agency: Environmental Record Search (ERS) Phone Number: 8003772430 Date last updated: Historical Database Date last checked: N/A Distance searched: 0.265 miles Sites: None Found

<u>Hist-MI</u>

Previously Listed Michigan Sites

ASTM/AAI Category: ERS Supplemental Govt Sources

Description: ERS has compiled records that have been previously listed in other agency databases. When ERS updates an agency database, if there is a record that was in the older version but the record is not found in the newer version, it is put into this database. The site may have been completely removed, or there was a significant change in the record such as Name, ID, or Address. The information from the old listing is preserved in this database along with which database it was originally in, It is also possible that it was moved from one database to another such as a LUST Open site receiving closure and now being listed in the LUST Closed database.

Agency: Environmental Record Search (ERS) Phone Number: 8003772430 Date last updated: Historical Database Date last checked: N/A Distance searched: 0.39 miles Sites: None Found

Hist-Mortuaries

Historic Sources US: Crematories/Mortuaries

ASTM/AAI Category: ERS Exclusive Historic Sources

Description: ERS has compiled proprietary lists of MILLIONS of records dating back to the 1800's that have shown up in historic resources and based on their classification, may have used hazardous materials or petroleum products. This listing includes sites such as: Mortuaries and Crematories. This classification includes establishments primarily engaged in preparing the dead for burial, conducting funerals, and cremating the dead. **Agency:** Environmental Record Search (ERS)

Phone Number: 8003772430 Date last updated: Historical Database Date last checked: N/A Distance searched: 0.265 miles Sites:

None Found

Hist-Petroleum

Historic Sources US: Petroleum Refining/ Manufacturing/ Chemicals ASTM/AAI Category: ERS Exclusive Historic Sources

Description: ERS has compiled proprietary lists of MILLIONS of records dating back to the 1800's that have shown up in historic resources and based on their classification, may have used hazardous materials or petroleum products. This listing includes sites such as: Petroleum Refining, Manufacturing, and/or processing Chemicals. This category covers establishments engaged primarily in producing gasoline, kerosene, distillate fuel oils, residual fuel oils, and lubricants through fractionation or straight distillation of crude oil, re-distillation of unfinished petroleum derivatives, cracking, or other processes. This category also includes establishments primarily engaged in manufacturing packaged

fuel, powdered fuel, and other products of petroleum and coal not elsewhere classified, asphalt and tar paving mixtures and paving blocks made of asphalt mixed. Furthermore, this category includes establishments primarily engaged in blending, compounding, and re-refining lubricating oils and greases from purchased mineral, animal, and vegetable materials.

Agency: Environmental Record Search (ERS) Phone Number: 8003772430 Date last updated: Historical Database Date last checked: N/A Distance searched: 0.265 miles Sites: None Found

Hist-Printers

Historic Sources US: Printers and Publishers ASTM/AAI Category: ERS Exclusive Historic Sources

Description: ERS has compiled proprietary lists of MILLIONS of records dating back to the 1800's that have shown up in historic resources and based on their classification, may have used hazardous materials or petroleum products. This listing includes sites such as: Printers and Publishers. This category is primarily engaged in publishing newspapers or in publishing and printing newspapers, publishing and printing periodicals, publishing and printing books and pamphlets. Other forms of publishing not elsewhere classified, such as, atlases, business service newsletters, calendars, catalogs, directories, guides, maps and map globe covers, paper patterns, race track programs, racing forms, sheet music, shopping news, technical manuals and papers, telephone directories, and yearbooks, as well as the activity of micropublishing. This category also includes, commercial printing of magazines, postage stamps, dollar bills, calendars, fine art prints, wallpaper, catalogs, coupons, directories, newspaper advertising inserts, playing cards, postcards, gift wrap, and product packaging and wrappers, greeting cards, blank books, including checkbooks and books with ruling paper, and loose-leaf binders. Furthermore, these industries are also engaged in typesetting for the trade, including advertising typesetting, hand or machine composition, photocomposition, phototypesetting, computer-controlled typesetting, and typographic composition.

Agency: Environmental Record Search (ERS)

Phone Number: 8003772430

Date last updated: Historical Database

Date last checked: N/A

Distance searched: 0.265 miles

Sites:

None Found

Hist-RV-Dealers

Historic Sources US: Trailer and Recreational Vehicle Dealers ASTM/AAI Category: ERS Exclusive Historic Sources

Description: ERS has compiled proprietary lists of MILLIONS of records dating back to the 1800's that have shown up in historic resources and based on their classification,

may have used hazardous materials or petroleum products. This listing includes sites such as: Trailer and Recreational Vehicle Dealers. This classification is comprised of establishments involved in the retail sale of new and used motor homes, recreational trailers, and campers (pickup coaches), motorcycles, motorboats and other watercraft, marine supplies, and outboard motors.

Agency: Environmental Record Search (ERS) Phone Number: 8003772430 Date last updated: Historical Database Date last checked: N/A Distance searched: 0.265 miles Sites: None Found

Hist-Salvage

Historic Sources US: Vehicle Salvage Yards or Wreckers ASTM/AAI Category: ERS Exclusive Historic Sources

Description: ERS has compiled proprietary lists of MILLIONS of records dating back to the 1800's that have shown up in historic resources and based on their classification, may have used hazardous materials or petroleum products. This listing includes sites such as: Vehicle Salvage Yards or Wreckers.

Agency: Environmental Record Search (ERS)

Phone Number: 8003772430

Date last updated: Historical Database

Date last checked: N/A

Distance searched: 0.265 miles

Sites:

None Found

Hist-Service Stations

Historic Sources US: Service Stations/Vehicle Fueling

ASTM/AAI Category: ERS Exclusive Historic Sources

Description: ERS has compiled proprietary lists of MILLIONS of records dating back to the 1800's that have shown up in historic resources and based on their classification, may have used hazardous materials or petroleum products. This listing includes sites such as: Service Stations/Vehicle Fueling Stations. This category includes gasoline service stations primarily engaged in selling gasoline and lubricating oils. These establishments frequently sell other merchandise, such as tires, batteries, and other automobile parts, or perform minor repair work.

Agency: Environmental Record Search (ERS) Phone Number: 8003772430 Date last updated: Historical Database Date last checked: N/A Distance searched: 0.265 miles Sites: None Found

Hist-Trucking

Historic Sources US: Trucking, Shipping, Delivery, and/or Storage ASTM/AAI Category: ERS Supplemental Historic Sources

Description: ERS has compiled proprietary lists of MILLIONS of records dating back to the 1800's that have shown up in historic resources and based on their classification, may have used hazardous materials or petroleum products. This listing includes sites such as: Trucking, Shipping, and/or Delivery Storage. This category covers establishments primarily engaged in furnishing trucking or transfer services without storage for freight generally weighing more than 100 pounds, in a single municipality, contiguous municipalities, or a municipality and its suburban areas. This category also includes establishments primarily engaged in the delivery of individually addressed letters, parcels, and packages (generally under 100 pounds), except by means of air transportation or by the United States Postal Service. This category covers establishments primarily engaged in furnishing "over-the-road" trucking services or storage services, including household goods either as common carriers or under special or individual contracts or agreements, for freight generally weighing more than 100 pounds. This category also includes establishments primarily engaged in the warehousing and storage of special products, not elsewhere classified, such as household goods, automobiles (dead storage only), furs (for the trade), textiles, oil, chemicals, lumber, whiskey, and goods at foreign trade zones, farm products, perishable goods under refrigeration.

Agency: Environmental Record Search (ERS)

Phone Number: 8003772430

Date last updated: Historical Database

Date last checked: N/A

Distance searched: 0.39 miles

Sites:

None Found

Hist-US

Previously Listed Federal Sites

ASTM/AAI Category: ERS Supplemental Govt Sources

Description: ERS has compiled records that have been previously listed in other agency databases. When ERS updates an agency database, if there is a record that was in the older version but the record is not found in the newer version, it is put into this database. The site may have been completely removed, or there was a significant change in the record such as Name, ID, or Address. The information from the old listing is preserved in this database along with which database it was originally in, It is also possible that it was moved from one database to another such as a LUST Open site receiving closure and now being listed in the LUST Closed database.

Agency: Environmental Record Search (ERS) Phone Number: 8003772430 Date last updated: Historical Database Date last checked: N/A Distance searched: 0.39 miles Sites: HERMAN MILLER INC Listed CROWN MOTORS LTD Listed MapID: 1 No Longer

MapID: 4 No Longer

Hist-US-EC Engineering Controls Sites List ASTM/AAI Category: Federal Inst/Eng Controls Description: Voluntary Action Program Sites with Engineering Controls placed on them and were identified by the Environmental Protection Agency. Agency: Environmental Protection Agency Phone Number: 8004249346 Date last updated: Historical Database Date last checked: N/A Distance searched: 0.64 miles Sites: None Found

Hist-US-IC

Sites with Institutional Controls ASTM/AAI Category: Federal Inst/Eng Controls Description: Voluntary Action Program Sites with Institutional Controls placed on them and were identified by the Environmental Protection Agency. Agency: Environmental Protection Agency Phone Number: 8004249346 Date last updated: Historical Database Date last checked: N/A Distance searched: 0.64 miles Sites: None Found

Hist-Vehicle-Parts

Historic Sources **US**: Vehicle Parts

ASTM/AAI Category: ERS Exclusive Historic Sources

Description: ERS has compiled proprietary lists of MILLIONS of records dating back to the 1800's that have shown up in historic resources and based on their classification, may have used hazardous materials or petroleum products. This listing includes sites such as: Vehicle Parts Dealers. This category includes establishments primarily engaged in the retail sale of new automobile tires, batteries, and other automobile parts and accessories.

Agency: Environmental Record Search (ERS) Phone Number: 8003772430 Date last updated: Historical Database Date last checked: N/A Distance searched: 0.265 miles Sites: None Found

HMIS-US

Hazardous Materials Information System ASTM/AA Category: Federal Emergency Release Reports

Description: Data includes spills, releases, or other incidents involving hazardous materials in commerce during the course of transportation. All modes of transportation are included except pipeline and bulk marine transportation. Data represent a census of all incidents reportable to the U.S. Department of Transportation (DOT). U.S. federal regulations require all spills meeting the following criteria to be reported, in writing, to DOT's Office of Hazardous Materials Safety:

As a direct result of hazardous materials:

a person is killed or receives injuries requiring hospitalization; or estimated property damage exceeds \$50,000; or an evacuation of the general public lasts for one or more hours; or a major transportation artery or facility is closed for one or more hours; or the operational flight pattern or routing of an aircraft is altered; or Fire, breakage, spillage, or suspected contamination occurs involving shipment of radioactive materials or infectious substances; or There as been a release of a marine pollutant exceeding 450 L or 400 kg; or Any unintentional release of a hazardous material from a package or any quantity of hazardous waste discharged during transportation.

Agency: US Department of Transportation Pipeline and Hazardous Materials Safety Administration

Phone Number: 2023664433 Date last updated: 2/25/2013 Date last checked: 2/13/2013 Distance searched: 0.265 miles Sites: None Found

ICIS-FEC-US

Integrated Compliance Information System for Federal Enforcement Data ASTM/AAI Category: ERS Supplemental Govt Sources

Description: The Integrated Compliance Information System (ICIS) tracks all formal administrative and judicial enforcement actions taken by the U.S. EPA and is used as the system of record to provide official enforcement data.

Agency: Environmental Protection Agency

Phone Number: 2025646962

Date last updated: 2/26/2013

Date last checked: 2/12/2013

Distance searched: 0.64 miles

Sites:

None Found

ICIS-NPDES-US

National Pollutant Discharge Elimination System (NPDES)

ASTM/AAI Category: ERS Supplemental Govt Sources

Description: Water pollution degrades surface waters making them unsafe for drinking, fishing, swimming, and other activities. As authorized by the Clean Water Act, the National Pollutant Discharge Elimination System (NPDES) permit program controls water pollution by regulating point sources that discharge pollutants into waters of the United States.

Agency: United States Environmental Protection Agency

Phone Number: 2022720167 Date last updated: 2/26/2013 Date last checked: 2/12/2013

Distance searched: 0.39 miles

Sites:

None Found

LUST-Closed-MI

Leaking Underground Storage Tanks, Closed Cases ASTM/AAI Category: State/Tribal LUST

Description: All closed lust cases where a release has occurred from an underground storage tank system, and where corrective actions have been completed to meet the appropriate land use criteria. Release information is included.

Agency: Michigan Department of Environmental Quality

Phone Number: 8006629278

Date last updated: 2/12/2013

Date last checked: 2/6/2013

Distance searched: 0.64 miles

Sites:

Sites:
Prince Hangar
Prince Hanger
Prince Hanger
Prince Hanger
Tulip City Air Service
Prince Corporation, Southview Ca

MapID: 3 Closed MapID: 3 Closed MapID: 3 Closed MapID: 3 Closed MapID: 6 Closed MapID: 7 Closed

LUST-Open-MI

Leaking Underground Storage Tanks, Open Cases ASTM/AAI Category: State/Tribal LUST

Description: All open lust cases where a release has occurred from an underground storage tank system, and where corrective actions have not been completed to meet the appropriate land use criteria.

Agency: Michigan Department of Environmental Quality Phone Number: 8006629278 Date last updated: 2/12/2013

Date last checked: 2/6/2013

Distance searched: 0.64 miles **Sites:** None Found

Med-Disposal-MI Medical Waste Disposal Services ASTM/AAI Category: ERS Supplemental Govt Sources Description: This database contains Medical Waste Disposal facilities. Services provided are the handling, storage, treatment, and disposal of medical waste. Agency: Michigan State Department of Environmental Quality Phone Number: 5173351146 Date last updated: 2/6/2013 Date last checked: 2/6/2013 Distance searched: 0.265 miles Sites: None Found

MINES-US

Mines Master Index File ASTM/AAI Category: ERS Supplemental Govt Sources Description: The Master Index file contains all mine identification numbers issued for mines active or opened since 1971.

Agency: United States Department of Labor Phone Number: 8777786055 Date last updated: 2/26/2013 Date last checked: 2/13/2013 Distance searched: 0.39 miles Sites: None Found

NPDES-MI

National Pollutant Discharge Elimination System ASTM/AAI Category: ERS Supplemental Govt Sources

Description: The NPDES program regulates pollutants discharged directly into waterways from wastewater sources. Data includes location information and contact information. **Agency:** Michigan Department of Environmental Quality **Phone Number:** 8006629278

Date last updated: 2/12/2013

Date last checked: 2/6/2013

Distance searched: 0.39 miles

Sites:

None Found

<u>NPL-US</u> National Priorities List ASTM/AAI Category: Federal NPL

Description: The National Priorities List is the list of national priorities among the known releases or threatened releases of hazardous substances, pollutants, or contaminants throughout the United States and its territories. The NPL is intended primarily to guide the EPA in determining which sites warrant further investigation. **Agency:** United States Environmental Protection Agency

Phone Number: 8004249346 Date last updated: 2/26/2013 Date last checked: 2/12/2013 Distance searched: 1.14 miles Sites: None Found

OGW-MI

Michigan Oil and Gas Wells ASTM/AAI Category: ERS Supplemental Govt Sources Description: Oil and Gas Wells identified by the Michigan Department of Environmental Quality, Office of Geological Survey. Agency: Michigan Department of Environmental Quality, Office of Geological Survey Phone Number: 5172411502 Date last updated: 2/12/2013 Date last checked: 2/7/2013 Distance searched: 0.39 miles Sites: SCHROTENBOER, HENRY Approved MapID: 5 Plugging

PADS-USPCB Registration Database SystemASTM/AAI Category: ERS Supplemental Govt SourcesDescription: PADS identifies generators, transporters, commercial storers and/or brokersand disposers of PCB's who are required to notify the EPA of such activities.Agency: Environmental Protection AgencyPhone Number: 2025660500Date last updated: 2/15/2013Date last checked: 2/12/2013Distance searched: 0.265 milesSites:None Found

PCB-US PCB Transformers

ASTM/AAI Category: ERS Supplemental Govt Sources

Description: Most recent PCB Transformer Registration Database. This database indicates the best known current status of registered PCB transformers Agency: U.S Environmental Protection Agency Phone Number: 7033088404 Date last updated: 2/13/2013 Date last checked: 2/12/2013 Distance searched: 0.265 miles Sites: None Found

PCS-US

Permit Compliance System for Clean Water Act ASTM/AAI Category: ERS Supplemental Govt Sources

Description: PCS is an information management system maintained by the Office of Compliance to track permit compliance and enforcement status of facilities regulated by the National Pollutant Discharge Elimination System (NPDES) under the Clean Water Act. PCS is designed to support the NPDES program at the state, regional, and national levels.

Agency: Environmental Protection Agency Phone Number: 2025640221 Date last updated: 2/26/2013 Date last checked: 2/13/2013 Distance searched: 0.265 miles Sites: None Found

PW-MI

Public WellsASTM/AAI Category: ERS Supplemental Govt SourcesDescription: This database includes community and non-community public wells.Agency: Michigan Department of Environmental QualityPhone Number: 8006629278Date last updated: 2/12/2013Date last checked: 2/5/2013Distance searched: 0.64 milesSites:None Found

RADINFO-US

Radiation Information DatabaseASTM/AAI Category: ERS Supplemental Govt SourcesDescription: Contains information about facilities that are regulated by the US EPAregulations for radiation and radioactivity.Agency: Environmental Protection Agency

Phone Number: 2023439775 Date last updated: 2/26/2013 Date last checked: 2/13/2013 Distance searched: 0.64 miles Sites: None Found

RCRA-COR-US

Resource Conservation and Recovery Act - Corrective Actions ASTM/AAI Category: Federal RCRA CORRACTS

Description: The primary goals of RCRA are to: Protect human health and the environment from the potential hazards of waste disposal. Conserve energy and natural resources. Reduce the amount of waste generated. Ensure that wastes are managed in an environmentally sound manner.

EPA estimates that between 50 and 70 percent of all TSDFs have some degree of environmental contamination requiring detailed investigation and perhaps cleanup. Under a program entitled Corrective Action, EPA has the statutory authority to require permitted and interim status TSDFs to clean up hazardous waste contamination.

Agency: United States Environmental Protection Agency

Phone Number: 8004249346 Date last updated: 3/21/2013 Date last checked: 2/12/2013 Distance searched: 1.14 miles Sites: None Found

RCRA-TSD-US

Resource Conservation and Recovery Act - Treatment, Storage, and Disposal sites ASTM/AAI Category: Federal RCRA non-CORRACTS TSD

Description: The primary goals of RCRA are to: Protect human health and the environment from the potential hazards of waste disposal. Conserve energy and natural resources. Reduce the amount of waste generated. Ensure that wastes are managed in an environmentally sound manner.

Treatment, Storage and Disposal Facility - Facilities that receive hazardous waste from generators or other facilities for treatment, storage or disposal of waste are known as TSDFs.

Agency: United States Environmental Protection Agency

Phone Number: 8004249346

Date last updated: 3/21/2013

Date last checked: 2/12/2013

Distance searched: 0.64 miles

Sites:

None Found

RCRA-US

Resource Conservation and Recovery Act ASTM/AAI Category: Federal RCRA Generators

Description: The primary goals of RCRA are to: Protect human health and the environment from the potential hazards of waste disposal. Conserve energy and natural resources. Reduce the amount of waste generated. Ensure that wastes are managed in an environmentally sound manner.

Agency: United States Environmental Protection Agency Phone Number: 8004249346 Date last updated: 4/1/2013 Date last checked: 2/12/2013 Distance searched: 0.265 miles Sites: HERMAN MILLER INC

MapID: 2 Listed

<u>RFG-Lab-US</u> Reformulated Gasoline (RFG) ASTM/AAI Category: ERS Supplemental Govt Sources Description: This database includes the list of registered Reformulated Gasoline Laboratories. Agency: Environmental Protection Agency, United States Phone Number: 2023439303 Date last updated: 2/13/2013 Date last checked: 2/12/2013 Distance searched: 0.265 miles Sites: None Found

ROD-US

Records of Decision

ASTM/AAI Category: ERS Supplemental Govt Sources

Description: The Record of Decision (ROD) is a public document that explains which cleanup alternatives will be used to clean up a Superfund site. The ROD for sites listed on the NPL (NPL Site Listing Process) is created from information generated during the Remedial Investigation/Feasibility Study (RI/FS).A ROD contains site history, site description, site characteristics, community participation, enforcement activities, past and present activities, contaminated media, the contaminants present, scope and role of response action and the remedy selected for cleanup.

Agency: Environmental Protection Agency

Phone Number: 8004249346 Date last updated: 2/15/2013 Date last checked: 2/13/2013 Distance searched: 0.64 miles Sites: None Found

Scrap-Tire-MI **Scrap Tire Facilities ASTM/AAI Category: ERS Supplemental Govt Sources** Description: List of Registered Scrap Tire Haulers, Scrap Tire Collection Sites, Scrap Tire Processors, Scrap Tire Certified End Users. Agency: Michigan State Department of Environmental Quality **Phone Number:** 5173354924 Date last updated: 2/6/2013 Date last checked: 2/6/2013 **Distance searched:** 0.265 miles Sites: None Found

SS2-Closed-MI

State of Michigan Owned or Operated Sites, Closed Cases ASTM/AAI Category: State/Tribal CERCLIS Equivalent

Description: Sites owned or operated by the State of Michigan that has become or does become environmentally contaminated must be reported to the State Owned Sites Cleanup Program. Closed sites are those in which the contamination has been cleared. Agency: Michigan Department of Environmental Quality

Phone Number: 8006629278

Date last updated: 2/12/2013

Date last checked: 2/7/2013 **Distance searched:** 0.64 miles

Sites:

None Found

SS2-Open-MI

State of Michigan Owned or Operated Sites, Open Cases ASTM/AAI Category: State/Tribal CERCLIS Equivalent

Description: Sites owned or operated by the State of Michigan that has become or does become environmentally contaminated must be reported to the State Owned Sites Cleanup Program. Open sites are reported sites that have contamination and has not been cleared.

Agency: Michigan Department of Environmental Quality **Phone Number: 8006629278** Date last updated: 2/12/2013 Date last checked: 2/7/2013 **Distance searched:** 0.64 miles Sites: None Found

SS-MI **General Contamination Sites**

ASTM/AAI Category: State/Tribal CERCLIS Equivalent

Description: List of General Contamination Sites a.k.a. (Part 201 Sites) kept by the Michigan Department of Environmental Quality. This list includes some Voluntary Cleanup Program Sites. Agency: Michigan Department of Environmental Quality Phone Number: 8006629278 Date last updated: 2/12/2013 Date last checked: 2/6/2013 Distance searched: 0.64 miles Sites: None Found

SSTS-US

Section 7 Tracking System

ASTM/AAI Category: ERS Supplemental Govt Sources

Description: All EPA-registered domestic pesticide-producing and device producing establishments and the pesticides produced based on data in the Section Seven Tracking System.

Agency: Environmental Protection Agency Phone Number: 2025644203 Date last updated: 4/3/2013 Date last checked: 3/13/2013 Distance searched: 0.39 miles Sites: None Found

<u>SWF-MI</u>

Solid Waste Facilities

ASTM/AAI Category: State/Tribal Landfill/Solid Waste

Description: Statewide database of Michigan solid waste facilities. Type of facilities include: Type II MSW Landfill, Type II MSW Incinerator Ash Landfill, Type III C&D Waste Landfill, Type III Industrial Waste Landfill, Type III Low Hazardous Waste Landfill, Solid Waste Processing Plant, Solid Waste Transfer Facility and Solid Waste Transfer Facility - Exempt.

Agency: Michigan Department of Environmental Quality

Phone Number: 8006629278

Date last updated: 2/12/2013

Date last checked: 2/6/2013

Distance searched: 0.64 miles

Sites:

None Found

<u>Tribal-LUST-Closed</u> Tribal Leaking Underground Storage Tanks ASTM/AAI Category: Federal LUST

Description: Leaking Underground Storage Tanks on Native American Land identified by the United States Environmental Protection Agency. Agency: United States Environmental Protection Agency Phone Number: 8004249346 Date last updated: 4/3/2013 Date last checked: 1/3/2013 Distance searched: 0.64 miles Sites: None Found

<u>Tribal-LUST-Open</u>

Tribal Leaking Underground Storage Tanks

ASTM/AAI Category: Federal LUST

Description: Leaking Underground Storage Tanks on Native American Land identified by the United States Environmental Protection Agency. Agency: United States Environmental Protection Agency Phone Number: 8004249346 Date last updated: 4/3/2013 Date last checked: 1/3/2013 Distance searched: 0.64 miles Sites: None Found

Tribal-USTTribal Underground Storage TanksASTM/AAI Category: Federal USTDescription: Underground Storage Tanks on Native American Land identified by theUnited States Environmental Protection Agency.Agency: United States Environmental Protection AgencyPhone Number: 8004249346Date last updated: 4/3/2013Date last checked: 1/3/2013Distance searched: 0.265 milesSites:None Found

TRIS-US

Toxics Release Inventory System

ASTM/AAI Category: ERS Supplemental Govt Sources

Description: TRIS is a EPA database reported annually by certain covered industry groups, as well as federal facilities. It contains information about more than 650 toxic chemicals that are being used, manufactured, treated, transported, or released into the environment, and includes information about waste management and pollution prevention activities.

Agency: Environmental Protection Agency

Phone Number: 8004249346 Date last updated: 2/25/2013 Date last checked: 2/22/2013 Distance searched: 0.265 miles Sites: None Found

TSCA-US

Toxics Substance Control Sites ASTM/AAI Category: ERS Supplemental Govt Sources

Description: TSCA addresses the production, importation, use, and disposal of specific chemicals including polychlorinated biphenyls (PCBs), asbestos, radon and lead-based paint.

Agency: U.S. Environmental Protection Agency Phone Number: 2025642501 Date last updated: 2/28/2013 Date last checked: 2/28/2013 Distance searched: 0.265 miles Sites:

None Found

USGS-WaterWells

Ground Water Site Inventory for Michigan

ASTM/AAI Category: ERS Supplemental Govt Sources

Description: The ground-water site inventory consists of records of wells, springs, test holes, tunnels, drains, and excavations in New York. Available site descriptive information includes well location information such as latitude and longitude, well depth, aquifer and water levels.

Agency: United States Geological Survey, Water Resources Program Phone Number: 9162783000 Date last updated: Historical Database Date last checked: N/A Distance searched: 1.14 miles Sites: None Found

<u>UST-MI</u>

Underground Storage Tanks ASTM/AAI Category: State/Tribal UST Description: Complete listing of active and closed Undergound Storage Tanks. Owner and tank information is provided. Agency: Michigan Department of Environmental Quality Phone Number: 8006629278 Date last updated: 2/12/2013 Date last checked: 2/7/2013 **Distance searched:** 0.39 miles **Sites:** Wingspan LLC

MapID: 3 Active

OCCURRENCES NOT MAPPED

The following occurrences were not mapped due to various reasons mostly resulting from incomplete or inaccurate address information. All of the following occurrences were determined to share the same zip code as the subject site. General status information is given with each occurrence along with any address information entered by the agency responsible for the list.

No unplottable sites requested.

DISCLAIMER, LIMITS AND LIABILITIES

All of the data presented in this report was garnered from public information maintained by governmental agencies. *Environmental Record Search (ERS)* cannot ensure that the data, which has been entered and maintained by others, is complete or accurate. Any, and all omissions, errors, negligence, accidentally or otherwise within the data received by *ERS* is assumed to be caused by others and *ERS* cannot and does not assume, take, or acknowledge any liability whatsoever for data. The extrapolation of the mapped locations is based solely on the accuracy of the data provided by others. Prior to relying completely on any mapped location within this report, its accuracy should be verified using other means such as further documentation or a field visit. *ERS* makes no representation, warranty or guaranty, express or implied regarding the accuracy of the data entered and maintained by others or the suitability of this report for a certain task.

The data presented in this report should only be interpreted by an experienced environmental professional that completely understands the potential inaccuracy of the data, the possible existence of contaminated occurrences that have not been listed, and the possibility that the governmental database misrepresents the actual status of an occurrence. Prior to relying completely on any of the data within this report, an environmental professional should verify the accuracy of the information presented.

It is important that the reader and/or end user of this information realize that the data gathered has not been verified for accuracy or completeness in any way by *ERS*. As much as possible, the data is presented unchanged to represent the actual data produced by these agencies.

ERS does however stand behind its representation of the data, any manually plotted occurrences, and all other items directly under its control. This report does comply (as far as the data is reasonably ascertainable as outlined in both the following standards) with section 8.2.1 of ASTM 1527-05 – Standard Environmental Record Sources and EPA's 40 CFR Part 312, All Appropriate Inquiries. *ERS* does ensure that the data is accurately reproduced from the original source. *ERS* backs the reporting of the data with \$2,000,000 of insurance.

The *ERS* logo, name, report design, presentation, maps, tables, etc., are the exclusive property of *ERS* and its parent company and affiliates. Except as provided below, information or images contained in this report may not be reproduced or distributed in whole or in part by any means without the prior written permission from *ERS*. United States and international copyright laws protect any and all reports produced by *ERS*.

The person or entity that purchased this report may make up to five (5) copies of the entire report or any part of it for archival purposes or to include as part of another report. All copyright information must remain intact and not be modified in any way.

Environmental Record Search (ERS) and Phase One, Inc. (POI) and their respective products/reports (i.e. RecCheck, LenderCheck, etc.) as well as their respective business operations, are **NOT** associated in any way with nor related to, First American Commercial Real Estate, Inc. (FACRES) and/or the First American Family of Companies.

Maps throughout this report were created using ArcGIS® software by Esri. ArcGIS® and ArcMap[™] are the intellectual property of Esri and are used herein under license. Copyright © Esri. All rights reserved. For more information about Esri® software, please visit <u>www.esri.com</u>. Topographic imagery used in maps throughout this report are Copyright © 2011 National Geographic Society. Street and aerial "hybrid" imagery used in maps throughout this report are Copyright © 2010 Microsoft Corporation and its data suppliers.

APPENDIX H

• SITE PHOTOGRAPHS •

Driesenga & Associates, Inc. Project #1310175.2A

150 Regent Boulevard Holland, Michigan





Northeast side of site



East side of site



South side of site



West side of site



Regent Boulevard



Brush pile on east end of side



North central manhole structure



General refuse in south side ditch of Regent Boulevard



North east manhole structure



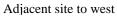
South side ditch



Electrical Units

Driesenga & Associates, Inc. Project #1310175.2A







Adjacent site to northwest



Adjacent site to northeast



Adjacent site to east



Adjacent site to southeast



Adjacent site to southwest

APPENDIX I

• QUALIFICATIONS OF THE ENV. PROFESSIONALS •

SUMMARY OF EXPERIENCE

PROJECT ROLE ENVIRONMENTAL CONSULTANT

EDUCATION BACHELOR OF SCIENCE GEOLOGY & EARTH SCIENCE CENTRAL MICHIGAN UNIVERSITY

PROFESSIONAL AFFILIATIONS

MICHIGAN CONCRETE ASSOCIATION

MICHIGAN CONCRETE PAVING ASSOCIATION

INTERNATIONAL CODE COUNCIL

Mr. Stork has developed a strong base of knowledge in the field of environmental issues through his education and through experience with various related positions in consulting companies since 1998.

Mr. Stork has contributed on environmental site assessment projects ranging from small residential properties to large-scale commercial facilities. The assessments have involved the preparation of Phase I Environmental Site Assessments and Asbestos Investigations.

Mr. Stork has also performed numerous surface and subsurface evaluations involving soil, surface water, and groundwater investigations. Investigative activities have included site inspections, implementation of drilling programs and sampling plans, contractor oversight, and data interpretation.

Mr. Stork's formal education includes Bachelors studies in Geology and Earth Science at Central Michigan University. Mr. Stork has also received professional certifications as State of Michigan Certified Storm Water Operator for Industrial Sites and training in OSHA 1910.120 40 Hour Health and Safety Training for Hazardous Waste Site Investigation.



DANIEL S. DRIESENGA, P.E.

SR. PROJECT MANAGER

SUMMARY OF EXPERIENCE

Mr. Driesenga has developed a strong base of knowledge in the field of environmental issues through his education and through experience with various positions in consulting organizations since 1987.

Mr. Driesenga has completed numerous environmental site assessment projects ranging from environmental site assessments of small residential properties to large-scale industrial facilities. The assessments have involved the preparation of Phase I and Phase II Environmental Site Assessments, as well as Baseline Environmental Assessments.

Mr. Driesenga has also performed numerous surface and subsurface evaluations involving soil, surface water, and groundwater investigations. Investigative activities have included site inspections, implementation of drilling programs and sampling plans, contractor oversight, and data interpretation.

Mr. Driesenga has worked on numerous underground storage tank (UST) closure, assessment, and corrective action evaluations. The projects range from single tank removals to the closure of large multi-tank systems.

Mr. Driesenga's formal education includes Bachelors studies in Civil Engineering at Michigan State University. Mr. Driesenga has also received professional certifications as State of Michigan Certified Storm Water Operator for Industrial Sites and training in OSHA 1910.120 40 Hour Health and Safety Training for Hazardous Waste Site Investigation.

PROJECT ROLE ENVIRONMENTAL CONSULTING

EDUCATION BACHELOR OF SCIENCE CIVIL ENGINEERING MICHIGAN STATE UNIVERSITY

REGISTRATIONS PROFESSIONAL ENGINEER STATE OF MICHIGAN

PROFESSIONAL AFFILIATIONS AMERICAN SOCIETY OF FOUNDATION ENGINEERS

> HOLLAND CHAMBER OF COMMERCE

